

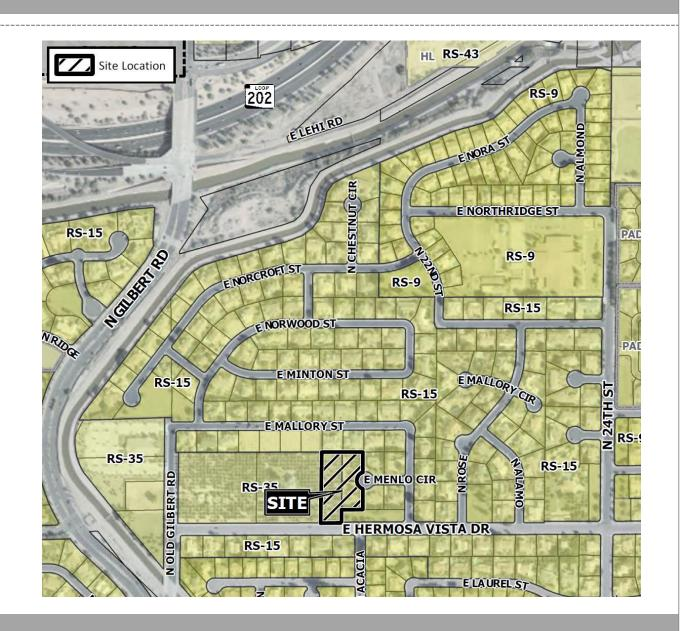
PLANNING & ZONING BOARD

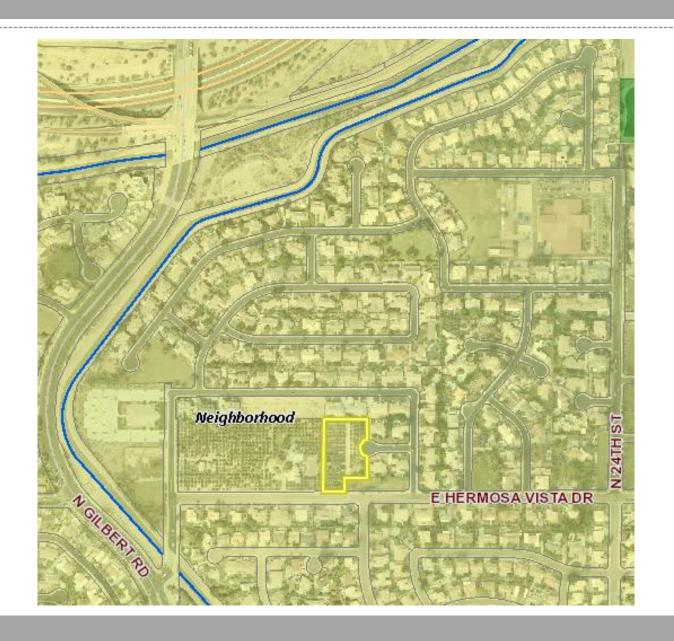


Z0N20-00841

Location

- South of the 202 Red Mountain Freeway
- East of Gilbert Road
- North side of Hermosa Vista Drive





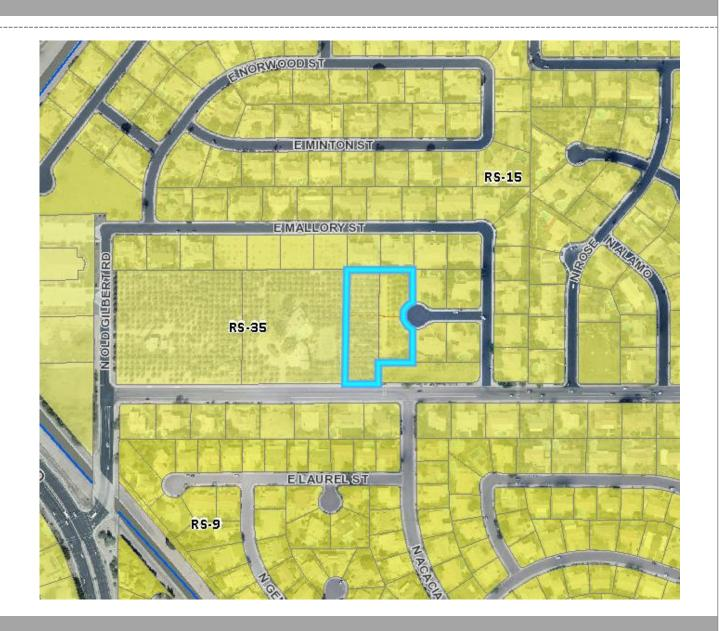
General Plan

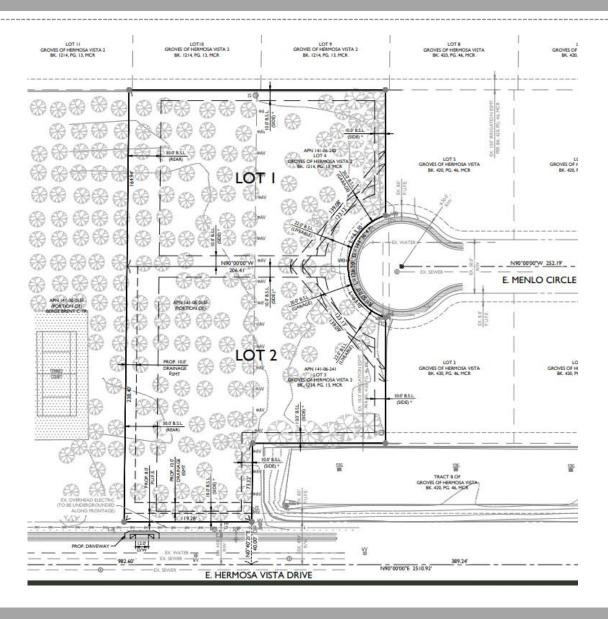
Neighborhood Suburban

- Safe places to live
- Primarily single residence
- Supportive uses include schools, parks, etc.

Zoning Single Residential 15 (RS-15)

 Provide areas for detached single residence housing





Request

- Rezone 1.1± acres from RS-35 to RS-15
- Replat Lots 3-4 of The Groves at Hermosa Vista II to become the plat for Menlo Circle

Purpose

Create two larger lots



Site Photos



Looking northwest towards the site from Hermosa Vista Drive

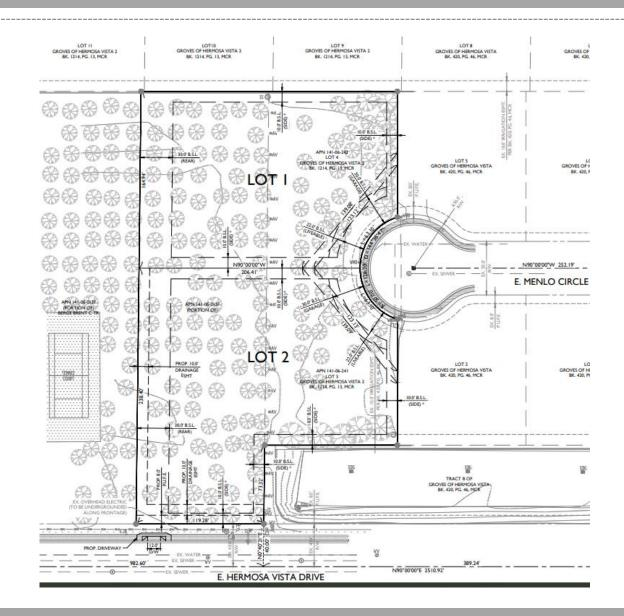


Looking west towards the site

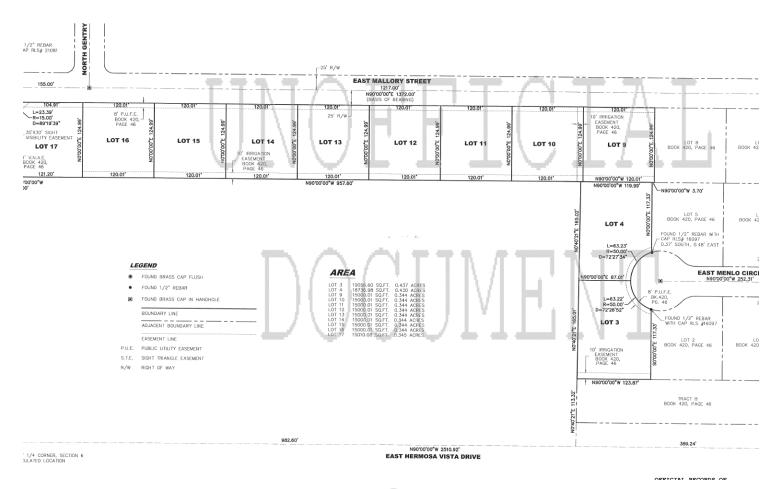
7

Site Plan

- RS-15 zoning district
- Lots 3 & 4 expand to west and become Lots 1 & 2 of Menlo Circle



Existing plat for The Groves of Hermosa Vista II



Summary

Findings

- ✓ Complies with the 2040 Mesa General Plan
- Meets review criteria for a preliminary plat outlined in the Mesa Subdivision Regulations

Staff Recommendation

Approval with Conditions



PLANNING & ZONING BOARD