

PLANNING & ZONING BOARD

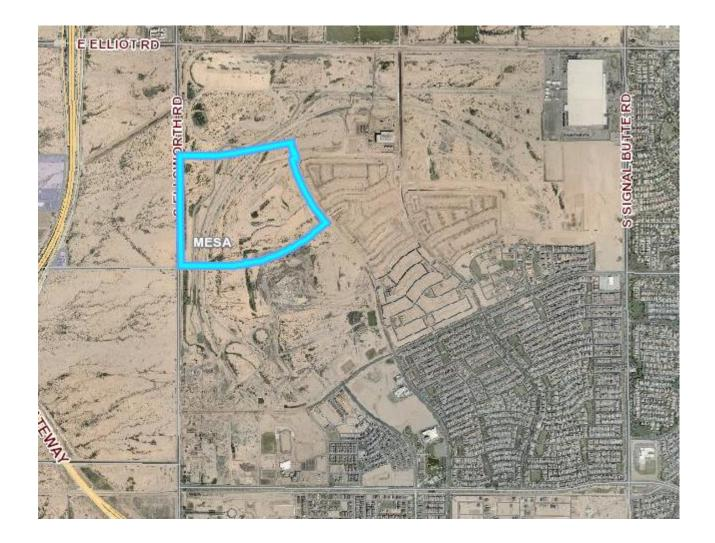
December 16, 2020



ZON20-00560

Ryan McCann, Planner II

December 16, 2020



Request

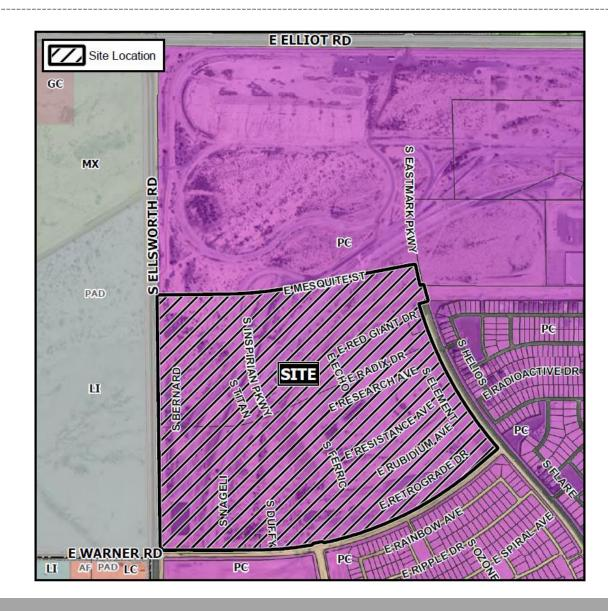
Preliminary Plat

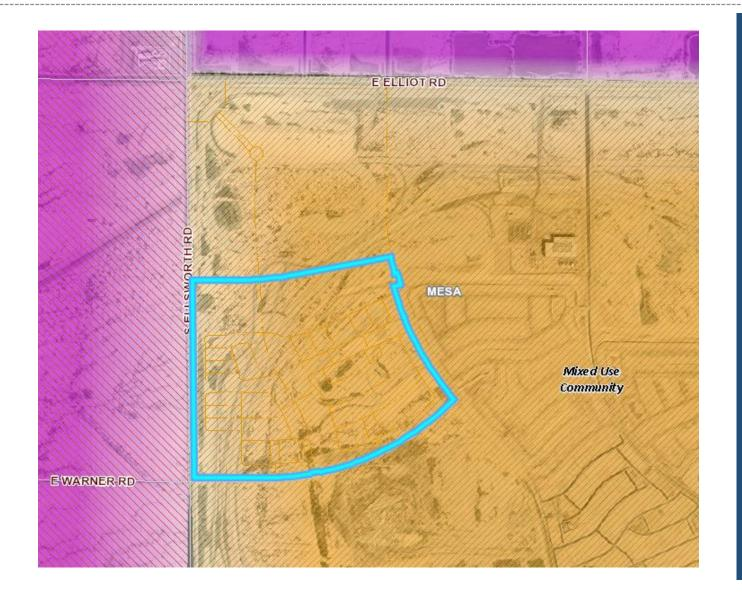
Purpose

 This request will allow the subdivision of land within the Eastmark Community for residential development

Location

 Located south of Elliot Road on the east side of Ellsworth Road





General Plan

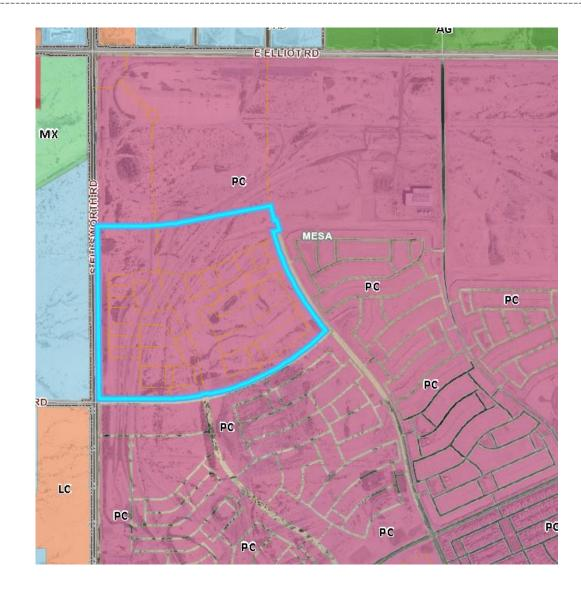
Mixed-Use Community

- Creation of live/work/play community
- Variety of land uses (low to high density residential, commercial, employment, etc.)

Zoning

Planned Community (PC)

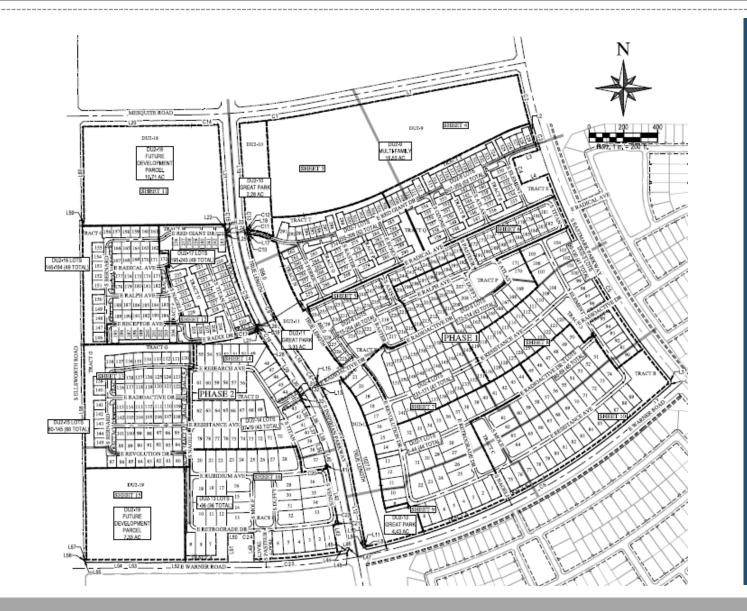
- Eastmark
- Development Unit 2



Street View



Looking east from Ellsworth Road



Preliminary Plat

- 602 single residence lots
- 3 future development parcels

Summary

Findings

- Complies with the 2040 Mesa General Plan
- Complies with the Eastmark Community Plan and Development Unit 2 Plan
- Meets the review criteria for Preliminary Plat outlined in Section 9-6-2 of the Mesa Subdivision Regulations

Staff Recommendation

Approval with Conditions



PLANNING & ZONING BOARD

December 16, 2020