RESOLUTION NO.

A RESOLUTION OF THE CITY COUNCIL OF THE CITY OF MESA, MARICOPA COUNTY, ARIZONA, CANVASSING, DECLARING, AND ADOPTING THE RESULTS OF THE PRIMARY ELECTION HELD AUGUST 4, 2020.

WHEREAS, on the 4th day of August 2020, the Primary Election of the qualified electors of the City of Mesa, Arizona, was held for the purposes set forth in Resolution No. 11456.

WHEREAS, the election returns were presented to and canvassed by the City Council of the City of Mesa on this 24th day of August, 2020, and the Maricopa County Final Official Results of the Primary Election are attached hereto and incorporated herein.

WHEREAS, the reports of the election boards as canvassed show there were 97,478 ballots cast.

WHEREAS, the number of votes cast for each candidate are as follows:

MAYOR

VERL FARNSWORTH	30,452
JOHN GILES	60,473

COUNCILMEMBER - DISTRICT 1

MARK FREEMAN10,265DANNY RAY4,709

COUNCILMEMBER - DISTRICT 2

JULIE SPILSBURY	8,486
JEREMY WHITTAKER	6,826

COUNCILMEMBER - DISTRICT 3

FRANCISCO HEREDIA 10,499

WHEREAS, at the Primary Election, JOHN GILES received a number of votes constituting a majority of all of the valid ballots cast for the office of Mayor and is hereby issued a certificate of election; and MARK FREEMAN received a number of votes constituting a majority of all of the valid ballots cast for the office of Councilmember – District 1 and is hereby issued a certificate of election; and JULIE SPILSBURY received a number of votes constituting a majority of all of the valid ballots cast for the office of Councilmember – District 1 and is hereby issued a majority of all of the valid ballots cast for the office of Councilmember – District 2 and is

hereby issued a certificate of election; and **FRANCISCO HEREDIA** received a number of votes constituting a majority of all of the valid ballots cast for the office of Councilmember – District 3 and is hereby issued a certificate of election.

NOW THEREFORE BE IT RESOLVED BY THE CITY COUNCIL OF THE CITY OF MESA, ARIZONA, AS FOLLOWS:

<u>Section 1</u>. That **JOHN GILES** is declared to be elected to the office of Mayor whose term shall commence on or after the first Monday in January 2021 and shall be for a period of four (4) years or until a successor is elected and qualified.

<u>Section 2</u>. That **MARK FREEMAN** is declared to be elected to the office of Councilmember– District 1 whose term shall commence on or after the first Monday in January 2021 and shall be for a period of four (4) years or until a successor is elected and qualified.

<u>Section 3</u>. That **JULIE SPILSBURY** is declared to be elected to the office of Councilmember– District 2 whose term shall commence on or after the first Monday in January 2021 and shall be for a period of four (4) years or until a successor is elected and qualified.

<u>Section 4</u>. That **FRANCISCO HEREDIA** is declared to be elected to the office of Councilmember – District 3 whose term shall commence on or after the first Monday in January 2021 and shall be for a period of four (4) years or until a successor is elected and qualified.

<u>Section 5</u>. That this Resolution shall be deemed the City of Mesa's official canvass, and the declaring and adopting of results of the Primary Election held the 4th day of August 2020 and that the following information required by A.R.S. § 16-646(A), is set forth herein and attached as **Exhibit A**:

- a. Number of ballots cast in each precinct and in Mesa.
- b. Number rejected in each precinct and in Mesa.
- c. Titles of the offices voted for and the name of each person voted for to fill the offices.
- d. Number of votes by precincts and Mesa received by each candidate.
- e. Number of ballots cast and the number of active registered voters Mesa and each Council District for which a candidate may be elected.

PASSED AND ADOPTED by the City Council of the City of Mesa, Maricopa County, Arizona, this 24th day of August, 2020.

APPROVED:

JOHN GILES, MAYOR

ATTEST:

DEE ANN MICKELSEN, CITY CLERK

FINAL OFFICIAL RESULTS Primary Election Maricopa County August 4, 2020

Elector Group	Counting Group	Ballots	Voters	Registered Voters	Turnout
REP	EARLY VOTE	52,219	52,219		47.64%
	ELECTION DAY	4,553	4,553		4.15%
	PROVISIONAL	55	55		0.05%
	Total	56,827	56,827	109,614	51.84%
DEM	EARLY VOTE	37,300	37,300		50.71%
	ELECTION DAY	1,480	1,480		2.01%
	PROVISIONAL	28	28		0.04%
	Total	38,808	38,808	73,550	52.76%
LBT	EARLY VOTE	356	356		12.41%
	ELECTION DAY	40	40		1.39%
	PROVISIONAL	0	0		0.00%
	Total	396	396	2,869	13.80%
NON	EARLY VOTE	1,323	1,323		1.43%
	ELECTION DAY	123	123		0.13%
	PROVISIONAL	1	1		0.00%
	Total	1,447	1,447	92,836	1.56%
Total	EARLY VOTE	91,198	91,198		32.70%
	ELECTION DAY	6,196	6,196		2.22%
	PROVISIONAL	84	84		0.03%
	Total	97,478	97,478	278,869	34.95%

Precincts Reported: 84 of 84 (100.00%) Registered Voters: 97,478 of 278,869 (34.95%) Ballots Cast: 97,478

Mesa-Mayor (Vote for 1)

Precincts Reported: 84 of 84 (100.00%)

	Total	
Times Cast	97,478 / 278,869	34.95%
Undervotes	6,157	
Overvotes	39	
Candidate	Total	
FARNSWORTH, VERL	30,452	33.36%
GILES, JOHN	60,473 66.25	
Write-in	357 0.39	
Total Votes	91,282	
	Total	

Mesa Dist 1-Councilmember (Vote for 1)

Precincts Reported: 14 of 14 (100.00%)

	Total	
Times Cast	17,309 / 46,284	37.40%
Undervotes	2,257	
Overvotes	10	
Candidate	Total	
FREEMAN, MARK	10,265	68.24%
RAY, DANNY	4,709	31.31%
Write-in	68 0.45%	
Total Votes	15,042	
	Total	

Mesa Dist 2-Councilmember (Vote for 1)

Precincts Reported: 11 of 11 (100.00%)

	Total	
Times Cast	16,558 / 44,904	36.87%
Undervotes	1,167	
Overvotes	41	
Candidate	Total	
SPILSBURY, JULIE	8,486	55.28%
WHITTAKER, JEREMY	6,826	44.47%
Write-in	38	0.25%
Total Votes	15,350	
	Total	

Mesa Dist 3-Councilmember (Vote for 1)

Precincts Reported: 12 of 12 (100.00%)

	Total	
Times Cast	13,014 / 43,716	29.77%
Undervotes	2,351	
Overvotes	0	
Candidate	Total	
HEREDIA, FRANCISCO	10,499	98.46%
Write-in	164	1.54%
Total Votes	10,663	
	Total	

FINAL OFFICIAL RESULTS STATEMENT OF VOTES CAST Primary Election Maricopa County August 4, 2020

Precinct	Registered Voters	Cards Cast	Voters Cast	% Turnout
CITY				
Mesa				
0022 APACHE	0	0	0	N/A
0024 APACHE WELLS	4,951	2,236	2236	45.16%
0026 ARBOLEDA	4,002	1,599	1599	39.96%
0035 AUGUSTA RANCH	3,661	1,145	1145	31.28%
0038 AZTEC SPRINGS	4,518	1,724	1724	38.16%
0053 BLOOM	1,242	331	331	26.65%
0063 BUCKLEY	2,957	755	755	25.53%
0074 CALYPSO	2,985	1,354	1354	45.36%
0080 CANDLELIGHT	4,774	2,057	2057	43.09%
0083 CANYON RIM	3,735	1,156	1156	30.95%
0091 CARRIAGE LANE	3,192	1,119	1119	35.06%
0098 CENTENNIAL	2,189	633	633	28.92%
0111 CITRUS GARDENS	3,684	1,376	1376	37.35%
0112 CITRUS GROVES	4,527	1,792	1792	39.58%
0118 CLOVER	1,426	372	372	26.09%
0147 COVINA	3,187	1,310	1310	41.10%
0154 CRISMON	4,798	1,794	1794	37.39%
0155 CROCUS	1,855	775	775	41.78%
0163 DALLAS	223	76	76	34.08%
0178 DESERT HAVEN	5,441	1,873	1873	34.42%
0194 DOBSON RANCH	5,119	1,945	1945	38.00%
0203 DUKE	2,838	1,007	1007	35.48%
0210 EASTMARK	2,210	782	782	35.38%
0211 EASTRIDGE	3,147	883	883	28.06%
0217 ELLSWORTH PARK	2,456	663	663	27.00%
0222 ENID PARK	3,542	1,585	1585	44.75%

Precinct	Registered Voters	Cards Cast	Voters Cast	% Turnout
0223 ENTZ	3,134	1,233	1233	39.34%
0226 ESCONDIDO	4,796	1,307	1307	27.25%
0227 ESQUIRE	4,845	1,134	1134	23.41%
0231 FAIRWAY	2,530	799	799	31.58%
0232 FALCON HILL	5,860	2,394	2394	40.85%
0233 FENIMORE	4,093	1,616	1616	39.48%
0243 FREMONT	2,636	982	982	37.25%
0252 GENE AUTRY	2,923	1,168	1168	39.96%
0262 GLENVIEW	3,690	1,584	1584	42.93%
0265 GOLDEN HILLS	4,894	1,347	1347	27.52%
0275 GREENFIELD PARK	5,754	2,097	2097	36.44%
0279 GROVES	4,573	1,744	1744	38.14%
0281 GUERRERO	3,737	789	789	21.11%
0287 HARMONY PARK	4,644	1,573	1573	33.87%
0289 HARRIS	1,149	303	303	26.37%
0294 HAWES	132	38	38	28.79%
0296 HERITAGE	4,033	954	954	23.65%
0298 HERMOSA VISTA	3,433	1,599	1599	46.58%
0307 HOHOKAM PARK	3,080	869	869	28.21%
0324 INDIAN SPRINGS	5,326	1,068	1068	20.05%
0346 KLEINMAN	5,693	1,203	1203	21.13%
0359 LAS SENDAS	5,098	2,238	2238	43.90%
0365 LEHI	2,577	924	924	35.86%
0372 LOBO	3,143	1,016	1016	32.33%
0379 LONGBOW	2,690	1,101	1101	40.93%
0381 LONGMORE	1,666	351	351	21.07%
0383 LOS ALAMOS	3,193	1,226	1226	38.40%
0409 MCAFEE PLACE	1,472	341	341	23.17%
0417 MESA GRAND	1,477	490	490	33.18%
0418 MESA LINDA	2,941	738	738	25.09%
0419 MESA VISTA	3,581	1,292	1292	36.08%
0450 OAK PARK	1,283	238	238	18.55%
0455 OASIS	5,687	2,665	2665	46.86%
0457 OLD WEST	3,565	933	933	26.17%
0467 OVAL	3,326	1,700	1700	51.11%
0468 PAINTED MOUNTAIN	2,485	1,099	1099	44.23%

·				
Precinct	Registered Voters	Cards Cast	Voters Cast	% Turnout
0471 PALM GARDENS	527	133	133	25.24%
0488 PARKWOOD	4,084	1,372	1372	33.59%
0496 PENNY LANE	1,461	336	336	23.00%
0503 PILGRIM	5,882	2,040	2040	34.68%
0516 PORTER	2,983	1,036	1036	34.73%
0517 PORTOBELLO	5,094	1,727	1727	33.90%
0529 RED MOUNTAIN	3,851	1,727	1727	44.85%
0532 REED PARK	1,732	417	417	24.08%
0543 RIVERVIEW	3,619	1,038	1038	28.68%
0566 SAN MICHELLE	5,319	1,932	1932	36.32%
0568 SAN MONTEGO	305	94	94	30.82%
0634 STRADA	81	27	27	33.33%
0642 SUN TRAILS	5,039	1,752	1752	34.77%
0650 SUNLAND VILLAGE	6,054	2,486	2486	41.06%
0668 TIERRA ESTE	2,228	864	864	38.78%
0672 TONTO	4,560	1,710	1710	37.50%
0688 VALENCIA GROVES	3,298	1,151	1151	34.90%
0708 WATER WORKS	3,533	1,240	1240	35.10%
0721 WESTWOOD	3,048	998	998	32.74%
0729 WIER	1,392	592	592	42.53%
0735 WILLIAMS FIELD	3,034	977	977	32.20%
0743 WOODGLEN	3,947	1,334	1334	33.80%
Mesa - Total	278,869	97,478	97,478	34.95%
CITY - Total	278,869	97,478	97,478	34.95%
CITY BY DISTRICT				
Mesa Dist 1				
0026 ARBOLEDA	4,002	1,599	1599	39.96%
0080 CANDLELIGHT	4,774	2,057	2057	43.09%
0147 COVINA	3,187	1,310	1310	41.10%
0203 DUKE	2,838	1,007	1007	35.48%
0231 FAIRWAY	2,530	799	799	31.58%
0262 GLENVIEW	3,690	1,584	1584	42.93%
0279 GROVES	4,573	1,744	1744	38.14%
0307 HOHOKAM PARK	3,080	869	869	28.21%
0365 LEHI	2,577	924	924	35.86%

Precinct	Registered Voters	Cards Cast	Voters Cast	% Turnout
0383 LOS ALAMOS	3,193	1,226	1226	38.40%
0419 MESA VISTA	3,581	1,292	1292	36.08%
0516 PORTER	2,983	1,036	1036	34.73%
0668 TIERRA ESTE	2,228	864	864	38.78%
0721 WESTWOOD	3,048	998	998	32.74%
Mesa Dist 1 - Total	46,284	17,309	17,309	37.40%
Mesa Dist 2				
0111 CITRUS GARDENS	3,684	1,376	1376	37.35%
0112 CITRUS GROVES	4,527	1,792	1792	39.58%
0222 ENID PARK	3,542	1,585	1585	44.75%
0223 ENTZ	3,134	1,233	1233	39.34%
0275 GREENFIELD PARK	5,754	2,097	2097	36.44%
0287 HARMONY PARK	4,644	1,573	1573	33.87%
0503 PILGRIM	5,882	2,040	2040	34.68%
0566 SAN MICHELLE	5,319	1,932	1932	36.32%
0634 STRADA	81	27	27	33.33%
0642 SUN TRAILS	5,039	1,752	1752	34.77%
0688 VALENCIA GROVES	3,298	1,151	1151	34.90%
Mesa Dist 2 - Total	44,904	16,558	16,558	36.87%
Mesa Dist 3				
0063 BUCKLEY	2,957	755	755	25.53%
0091 CARRIAGE LANE	3,192	1,119	1119	35.06%
0154 CRISMON	4,798	1,794	1794	37.39%
0194 DOBSON RANCH	5,119	1,945	1945	38.00%
0227 ESQUIRE	4,845	1,134	1134	23.41%
0289 HARRIS	1,149	303	303	26.37%
0324 INDIAN SPRINGS	5,326	1,068	1068	20.05%
0381 LONGMORE	1,666	351	351	21.07%
0457 OLD WEST	3,565	933	933	26.17%
0543 RIVERVIEW	3,619	1,038	1038	28.68%
0708 WATER WORKS	3,533	1,240	1240	35.10%
0743 WOODGLEN	3,947	1,334	1334	33.80%
Mesa Dist 3 - Total	43,716	13,014	13,014	29.77%
Mesa Dist 4				
0098 CENTENNIAL	2,189	633	633	28.92%

Mesa Dist 5 - Total Mesa Dist 6	1,392 53,685	22,429	22,429	41.78%
			22,429	41.78%
	1,392			
0729 WIER	1 202	592	592	42.53%
0672 TONTO	4,560	1,710	1710	37.50%
0529 RED MOUNTAIN	3,851	1,727	1727	44.85%
0468 PAINTED MOUNT	AIN 2,485	1,099	1099	44.23%
0379 LONGBOW	2,690	1,101	1101	40.93%
0359 LAS SENDAS	5,098	2,238	2238	43.90%
0298 HERMOSA VISTA	3,433	1,599	1599	46.58%
0294 HAWES	132	38	38	28.79%
0252 GENE AUTRY	2,923	1,168	1168	39.96%
0243 FREMONT	2,636	982	982	37.25%
0233 FENIMORE	4,093	1,616	1616	39.48%
0232 FALCON HILL	5,860	2,394	2394	40.85%
0163 DALLAS	223	76	76	34.08%
0155 CROCUS	1,855	775	775	41.78%
0074 CALYPSO	2,985	1,354	1354	45.36%
0038 AZTEC SPRINGS	4,518	1,724	1724	38.16%
0024 APACHE WELLS	4,951	2,236	2236	45.16%
0022 APACHE	0	0	0	N/A
Mesa Dist 5				
Mesa Dist 4 - Total	30,427	7,307	7,307	24.01%
0532 REED PARK	1,732	417	417	24.08%
0496 PENNY LANE	1,461	336	336	23.00%
0471 PALM GARDENS	527	133	133	25.24%
0450 OAK PARK	1,283	238	238	18.55%
0418 MESA LINDA	2,941	738	738	25.09%
0417 MESA GRAND	1,477	490	490	33.18%
0409 MCAFEE PLACE	1,472	341	341	23.17%
0346 KLEINMAN	5,693	1,203	1203	21.13%
0296 HERITAGE	4,033	954	954	23.65%
0281 GUERRERO	3,737	789	789	21.11%
0217 ELLSWORTH PARK	2,456	663	663	27.00%
0118 CLOVER	1,426	372	372	26.09%
Precinct	Registered Voters	Cards Cast	Voters Cast	% Turnout

Precinct	Registered Voters	Cards Cast	Voters Cast	% Turnout
0053 BLOOM	1,242	331	331	26.65%
0083 CANYON RIM	3,735	1,156	1156	30.95%
0178 DESERT HAVEN	5,441	1,873	1873	34.42%
0210 EASTMARK	2,210	782	782	35.38%
0211 EASTRIDGE	3,147	883	883	28.06%
0226 ESCONDIDO	4,796	1,307	1307	27.25%
0265 GOLDEN HILLS	4,894	1,347	1347	27.52%
0372 LOBO	3,143	1,016	1016	32.33%
0455 OASIS	5,687	2,665	2665	46.86%
0467 OVAL	3,326	1,700	1700	51.11%
0488 PARKWOOD	4,084	1,372	1372	33.59%
0517 PORTOBELLO	5,094	1,727	1727	33.90%
0568 SAN MONTEGO	305	94	94	30.82%
0650 SUNLAND VILLAGE	6,054	2,486	2486	41.06%
0735 WILLIAMS FIELD	3,034	977	977	32.20%
Mesa Dist 6 - Total	59,853	20,861	20,861	34.85%
CITY BY DISTRICT - Total	278,869	97,478	97,478	34.95%

Mesa-Mayor (Vote for 1) **** - Insufficient Turnout to Protect Voter Privacy

Precinct	Registered Voters	Undervotes	Overvotes
СІТҮ			
Mesa			
0022 APACHE	0	0	0
0024 APACHE WELLS	4,951	135	0
0026 ARBOLEDA	4,002	63	1
0035 AUGUSTA RANCH	3,661	82	0
0038 AZTEC SPRINGS	4,518	124	1
0053 BLOOM	1,242	15	0
0063 BUCKLEY	2,957	62	0
0074 CALYPSO	2,985	105	0
0080 CANDLELIGHT	4,774	88	4
0083 CANYON RIM	3,735	84	0
0091 CARRIAGE LANE	3,192	98	0
0098 CENTENNIAL	2,189	32	0
0111 CITRUS GARDENS	3,684	107	0
0112 CITRUS GROVES	4,527	123	3
0118 CLOVER	1,426	14	1
0147 COVINA	3,187	63	0
0154 CRISMON	4,798	129	1
0155 CROCUS	1,855	48	0
0163 DALLAS	223	9	0
0178 DESERT HAVEN	5,441	142	0
0194 DOBSON RANCH	5,119	157	0
0203 DUKE	2,838	88	0
0210 EASTMARK	2,210	52	0
0211 EASTRIDGE	3,147	79	1
0217 ELLSWORTH PARK	2,456	40	0
0222 ENID PARK	3,542	91	1
0223 ENTZ	3,134	57	1
0226 ESCONDIDO	4,796	80	2

Precinct	FARNSWORTH, VERL	(NON)	GILES, JOHN (NON)	
CITY				
Mesa				
0022 APACHE	0		0	
0024 APACHE WELLS	640	30.46%	1,454	69.21%
0026 ARBOLEDA	530	34.53%	998	65.02%
0035 AUGUSTA RANCH	319	30.01%	739	69.52%
0038 AZTEC SPRINGS	516	32.27%	1,077	67.35%
0053 BLOOM	106	33.54%	210	66.46%
0063 BUCKLEY	236	34.05%	452	65.22%
0074 CALYPSO	449	35.95%	795	63.65%
0080 CANDLELIGHT	653	33.23%	1,307	66.51%
0083 CANYON RIM	369	34.42%	699	65.21%
0091 CARRIAGE LANE	295	28.89%	722	70.71%
0098 CENTENNIAL	215	35.77%	384	63.89%
0111 CITRUS GARDENS	398	31.36%	863	68.01%
0112 CITRUS GROVES	575	34.51%	1,085	65.13%
0118 CLOVER	129	36.13%	227	63.59%
0147 COVINA	414	33.20%	830	66.56%
0154 CRISMON	492	29.57%	1,166	70.07%
0155 CROCUS	286	39.34%	439	60.39%
0163 DALLAS	29	43.28%	38	56.72%
0178 DESERT HAVEN	579	33.45%	1,147	66.26%
0194 DOBSON RANCH	515	28.80%	1,269	70.97%
0203 DUKE	288	31.34%	630	68.55%
0210 EASTMARK	214	29.32%	513	70.27%
0211 EASTRIDGE	337	41.97%	461	57.41%
0217 ELLSWORTH PARK	262	42.05%	361	57.95%
0222 ENID PARK	585	39.18%	905	60.62%
0223 ENTZ	386	32.85%	786	66.89%
0226 ESCONDIDO	456	37.22%	766	62.53%

Precinct	Write-in		Total Votes
CITY			
Mesa			
0022 APACHE	0		0
0024 APACHE WELLS	7	0.33%	2,101
0026 ARBOLEDA	7	0.46%	1,535
0035 AUGUSTA RANCH	5	0.47%	1,063
0038 AZTEC SPRINGS	6	0.38%	1,599
0053 BLOOM	0	0.00%	316
0063 BUCKLEY	5	0.72%	693
0074 CALYPSO	5	0.40%	1,249
0080 CANDLELIGHT	5	0.25%	1,965
0083 CANYON RIM	4	0.37%	1,072
0091 CARRIAGE LANE	4	0.39%	1,021
0098 CENTENNIAL	2	0.33%	601
0111 CITRUS GARDENS	8	0.63%	1,269
0112 CITRUS GROVES	6	0.36%	1,666
0118 CLOVER	1	0.28%	357
0147 COVINA	3	0.24%	1,247
0154 CRISMON	6	0.36%	1,664
0155 CROCUS	2	0.28%	727
0163 DALLAS	0	0.00%	67
0178 DESERT HAVEN	5	0.29%	1,731
0194 DOBSON RANCH	4	0.22%	1,788
0203 DUKE	1	0.11%	919
0210 EASTMARK	3	0.41%	730
0211 EASTRIDGE	5	0.62%	803
0217 ELLSWORTH PARK	0	0.00%	623
0222 ENID PARK	3	0.20%	1,493
0223 ENTZ	3	0.26%	1,175
0226 ESCONDIDO	3	0.24%	1,225

		S	
Precinct	Registered Voters	Undervotes	Overvotes
0227 ESQUIRE	4,845	71	1
0231 FAIRWAY	2,530	58	3
0232 FALCON HILL	5,860	150	1
0233 FENIMORE	4,093	113	0
0243 FREMONT	2,636	54	0
0252 GENE AUTRY	2,923	53	0
0262 GLENVIEW	3,690	64	1
0265 GOLDEN HILLS	4,894	108	0
0275 GREENFIELD PARK	5,754	112	1
0279 GROVES	4,573	79	0
0281 GUERRERO	3,737	55	1
0287 HARMONY PARK	4,644	82	0
0289 HARRIS	1,149	28	0
0294 HAWES	132	2	0
0296 HERITAGE	4,033	73	0
0298 HERMOSA VISTA	3,433	101	0
0307 HOHOKAM PARK	3,080	43	2
0324 INDIAN SPRINGS	5,326	102	2
0346 KLEINMAN	5,693	77	1
0359 LAS SENDAS	5,098	145	0
0365 LEHI	2,577	51	0
0372 LOBO	3,143	72	0
0379 LONGBOW	2,690	61	0
0381 LONGMORE	1,666	37	0
0383 LOS ALAMOS	3,193	59	0
0409 MCAFEE PLACE	1,472	22	0
0417 MESA GRAND	1,477	34	0
0418 MESA LINDA	2,941	42	0
0419 MESA VISTA	3,581	99	0
0450 OAK PARK	1,283	19	0
0455 OASIS	5,687	176	0
0457 OLD WEST	3,565	51	0
0467 OVAL	3,326	111	0

Precinct	FARNSWORTH, VERL	(NON)	GILES, JOHN (NON)	
0227 ESQUIRE	344	32.39%	711	66.95%
0231 FAIRWAY	196	26.56%	540	73.17%
0232 FALCON HILL	768	34.24%	1,468	65.45%
0233 FENIMORE	482	32.07%	1,018	67.73%
0243 FREMONT	338	36.42%	583	62.82%
0252 GENE AUTRY	386	34.62%	726	65.11%
0262 GLENVIEW	396	26.07%	1,115	73.40%
0265 GOLDEN HILLS	406	32.77%	831	67.07%
0275 GREENFIELD PARK	734	37.00%	1,241	62.55%
0279 GROVES	470	28.23%	1,189	71.41%
0281 GUERRERO	276	37.65%	454	61.94%
0287 HARMONY PARK	497	33.33%	987	66.20%
0289 HARRIS	118	42.91%	156	56.73%
0294 HAWES	12	33.33%	24	66.67%
0296 HERITAGE	297	33.71%	579	65.72%
0298 HERMOSA VISTA	476	31.78%	1,019	68.02%
0307 HOHOKAM PARK	282	34.22%	537	65.17%
0324 INDIAN SPRINGS	358	37.14%	602	62.45%
0346 KLEINMAN	407	36.18%	712	63.29%
0359 LAS SENDAS	598	28.57%	1,486	71.00%
0365 LEHI	312	35.74%	558	63.92%
0372 LOBO	313	33.16%	627	66.42%
0379 LONGBOW	347	33.37%	689	66.25%
0381 LONGMORE	103	32.80%	207	65.92%
0383 LOS ALAMOS	387	33.16%	777	66.58%
0409 MCAFEE PLACE	130	40.75%	187	58.62%
0417 MESA GRAND	143	31.36%	313	68.64%
0418 MESA LINDA	239	34.34%	449	64.51%
0419 MESA VISTA	400	33.53%	787	65.97%
0450 OAK PARK	73	33.33%	145	66.21%
0455 OASIS	876	35.19%	1,606	64.52%
0457 OLD WEST	324	36.73%	550	62.36%
0467 OVAL	444	27.94%	1,139	71.68%

Precinct	Write-in		Total Votes
0227 ESQUIRE	7	0.66%	1,062
0231 FAIRWAY	2	0.27%	738
0232 FALCON HILL	7	0.31%	2,243
0233 FENIMORE	3	0.20%	1,503
0243 FREMONT	7	0.75%	928
0252 GENE AUTRY	3	0.27%	1,115
0262 GLENVIEW	8	0.53%	1,519
0265 GOLDEN HILLS	2	0.16%	1,239
0275 GREENFIELD PARK	9	0.45%	1,984
0279 GROVES	6	0.36%	1,665
0281 GUERRERO	3	0.41%	733
0287 HARMONY PARK	7	0.47%	1,491
0289 HARRIS	1	0.36%	275
0294 HAWES	0	0.00%	36
0296 HERITAGE	5	0.57%	881
0298 HERMOSA VISTA	3	0.20%	1,498
0307 HOHOKAM PARK	5	0.61%	824
0324 INDIAN SPRINGS	4	0.41%	964
0346 KLEINMAN	6	0.53%	1,125
0359 LAS SENDAS	9	0.43%	2,093
0365 LEHI	3	0.34%	873
0372 LOBO	4	0.42%	944
0379 LONGBOW	4	0.38%	1,040
0381 LONGMORE	4	1.27%	314
0383 LOS ALAMOS	3	0.26%	1,167
0409 MCAFEE PLACE	2	0.63%	319
0417 MESA GRAND	0	0.00%	456
0418 MESA LINDA	8	1.15%	696
0419 MESA VISTA	6	0.50%	1,193
0450 OAK PARK	1	0.46%	219
0455 OASIS	7	0.28%	2,489
0457 OLD WEST	8	0.91%	882
0467 OVAL	6	0.38%	1,589

	Registered Voters	Undervotes	Overvotes
Precinct			
0468 PAINTED MOUNTAIN	2,485	58	0
0471 PALM GARDENS	527	6	0
0488 PARKWOOD	4,084	89	0
0496 PENNY LANE	1,461	24	0
0503 PILGRIM	5,882	128	1
0516 PORTER	2,983	47	0
0517 PORTOBELLO	5,094	150	0
0529 RED MOUNTAIN	3,851	107	0
0532 REED PARK	1,732	28	0
0543 RIVERVIEW	3,619	62	0
0566 SAN MICHELLE	5,319	104	1
0568 SAN MONTEGO	305	7	0
0634 STRADA	81	0	0
0642 SUN TRAILS	5,039	93	3
0650 SUNLAND VILLAGE	6,054	185	0
0668 TIERRA ESTE	2,228	31	0
0672 TONTO	4,560	80	0
0688 VALENCIA GROVES	3,298	58	0
0708 WATER WORKS	3,533	90	2
0721 WESTWOOD	3,048	22	1
0729 WIER	1,392	43	0
0735 WILLIAMS FIELD	3,034	67	0
0743 WOODGLEN	3,947	107	2
Mesa - Total	278,869	6,157	39
CITY - Total	278,869	6,157	39
CITY BY DISTRICT			
Mesa Dist 1			
0026 ARBOLEDA	4,002	63	1
0080 CANDLELIGHT	4,774	88	4
0147 COVINA	3,187	63	0
0203 DUKE	2,838	88	0
0231 FAIRWAY	2,530	58	3

Precinct	FARNSWORTH, VERL	(NON)	GILES, JOHN (NON)	
0468 PAINTED MOUNTAIN	337	32.37%	701	67.34%
0471 PALM GARDENS	53	41.73%	72	56.69%
0488 PARKWOOD	441	34.37%	838	65.32%
0496 PENNY LANE	103	33.01%	206	66.03%
0503 PILGRIM	648	33.91%	1,255	65.67%
0516 PORTER	340	34.38%	648	65.52%
0517 PORTOBELLO	555	35.19%	1,020	64.68%
0529 RED MOUNTAIN	528	32.59%	1,087	67.10%
0532 REED PARK	133	34.19%	253	65.04%
0543 RIVERVIEW	320	32.79%	653	66.91%
0566 SAN MICHELLE	656	35.91%	1,165	63.77%
0568 SAN MONTEGO	31	35.63%	55	63.22%
0634 STRADA	13	48.15%	14	51.85%
0642 SUN TRAILS	552	33.33%	1,092	65.94%
0650 SUNLAND VILLAGE	813	35.33%	1,475	64.10%
0668 TIERRA ESTE	280	33.61%	551	66.15%
0672 TONTO	558	34.23%	1,065	65.34%
0688 VALENCIA GROVES	370	33.85%	719	65.78%
0708 WATER WORKS	354	30.84%	788	68.64%
0721 WESTWOOD	268	27.49%	700	71.79%
0729 WIER	184	33.52%	365	66.48%
0735 WILLIAMS FIELD	330	36.26%	577	63.41%
0743 WOODGLEN	380	31.02%	839	68.49%
Mesa - Total	30,452	33.36%	60,473	66.25%
CITY - Total	30,452	33.36%	60,473	66.25%
CITY BY DISTRICT				
Mesa Dist 1				
0026 ARBOLEDA	530	34.53%	998	65.02%
0080 CANDLELIGHT	653	33.23%	1,307	66.51%
0147 COVINA	414	33.20%	830	66.56%
0203 DUKE	288	31.34%	630	68.55%
0231 FAIRWAY	196	26.56%	540	73.17%

Precinct	Write-in		Total Votes
0468 PAINTED MOUNTAIN	3	0.29%	1,041
0471 PALM GARDENS	2	1.57%	127
0488 PARKWOOD	4	0.31%	1,283
0496 PENNY LANE	3	0.96%	312
0503 PILGRIM	8	0.42%	1,911
0516 PORTER	1	0.10%	989
0517 PORTOBELLO	2	0.13%	1,577
0529 RED MOUNTAIN	5	0.31%	1,620
0532 REED PARK	3	0.77%	389
0543 RIVERVIEW	3	0.31%	976
0566 SAN MICHELLE	6	0.33%	1,827
0568 SAN MONTEGO	1	1.15%	87
0634 STRADA	0	0.00%	27
0642 SUN TRAILS	12	0.72%	1,656
0650 SUNLAND VILLAGE	13	0.56%	2,301
0668 TIERRA ESTE	2	0.24%	833
0672 TONTO	7	0.43%	1,630
0688 VALENCIA GROVES	4	0.37%	1,093
0708 WATER WORKS	6	0.52%	1,148
0721 WESTWOOD	7	0.72%	975
0729 WIER	0	0.00%	549
0735 WILLIAMS FIELD	3	0.33%	910
0743 WOODGLEN	6	0.49%	1,225
Mesa - Total	357	0.39%	91,282
CITY - Total	357	0.39%	91,282
CITY BY DISTRICT			
Mesa Dist 1			
0026 ARBOLEDA	7	0.46%	1,535
0080 CANDLELIGHT	5	0.25%	1,965
0147 COVINA	3	0.24%	1,247
0203 DUKE	1	0.11%	919
0231 FAIRWAY	2	0.27%	738

Precinct	Registered Voters	Undervotes	Overvotes
0262 GLENVIEW	∝ > 3,690	⊃ 64	1
0279 GROVES	4,573	79	0
0307 HOHOKAM PARK	3,080	43	2
0365 LEHI	2,577	51	0
0383 LOS ALAMOS	3,193	59	0
0419 MESA VISTA	3,581	99	0
0516 PORTER	2,983	47	0
0668 TIERRA ESTE	2,228	31	0
0721 WESTWOOD	3,048	22	1
Mesa Dist 1 - Total	46,284	855	12
Mesa Dist 2			
0111 CITRUS GARDENS	3,684	107	0
0112 CITRUS GROVES	4,527	123	3
0222 ENID PARK	3,542	91	1
0223 ENTZ	3,134	57	1
0275 GREENFIELD PARK	5,754	112	1
0287 HARMONY PARK	4,644	82	0
0503 PILGRIM	5,882	128	1
0566 SAN MICHELLE	5,319	104	1
0634 STRADA	81	0	0
0642 SUN TRAILS	5,039	93	3
0688 VALENCIA GROVES	3,298	58	0
Mesa Dist 2 - Total	44,904	955	11
Mesa Dist 3			
0063 BUCKLEY	2,957	62	0
0091 CARRIAGE LANE	3,192	98	0
0154 CRISMON	4,798	129	1
0194 DOBSON RANCH	5,119	157	0
0227 ESQUIRE	4,845	71	1
0289 HARRIS	1,149	28	0
0324 INDIAN SPRINGS	5,326	102	2
0381 LONGMORE	1,666	37	0
0457 OLD WEST	3,565	51	0

Precinct	FARNSWORTH, VERL	(NON)	GILES, JOHN (NON)	
0262 GLENVIEW	396	26.07%	1,115	73.40%
0279 GROVES	470	28.23%	1,189	71.41%
0307 HOHOKAM PARK	282	34.22%	537	65.17%
0365 LEHI	312	35.74%	558	63.92%
0383 LOS ALAMOS	387	33.16%	777	66.58%
0419 MESA VISTA	400	33.53%	787	65.97%
0516 PORTER	340	34.38%	648	65.52%
0668 TIERRA ESTE	280	33.61%	551	66.15%
0721 WESTWOOD	268	27.49%	700	71.79%
Mesa Dist 1 - Total	5,216	31.72%	11,167	67.92%
Mesa Dist 2				
0111 CITRUS GARDENS	398	31.36%	863	68.01%
0112 CITRUS GROVES	575	34.51%	1,085	65.13%
0222 ENID PARK	585	39.18%	905	60.62%
0223 ENTZ	386	32.85%	786	66.89%
0275 GREENFIELD PARK	734	37.00%	1,241	62.55%
0287 HARMONY PARK	497	33.33%	987	66.20%
0503 PILGRIM	648	33.91%	1,255	65.67%
0566 SAN MICHELLE	656	35.91%	1,165	63.77%
0634 STRADA	13	48.15%	14	51.85%
0642 SUN TRAILS	552	33.33%	1,092	65.94%
0688 VALENCIA GROVES	370	33.85%	719	65.78%
Mesa Dist 2 - Total	5,414	34.72%	10,112	64.85%
Mesa Dist 3				
0063 BUCKLEY	236	34.05%	452	65.22%
0091 CARRIAGE LANE	295	28.89%	722	70.71%
0154 CRISMON	492	29.57%	1,166	70.07%
0194 DOBSON RANCH	515	28.80%	1,269	70.97%
0227 ESQUIRE	344	32.39%	711	66.95%
0289 HARRIS	118	42.91%	156	56.73%
0324 INDIAN SPRINGS	358	37.14%	602	62.45%
0381 LONGMORE	103	32.80%	207	65.92%
0457 OLD WEST	324	36.73%	550	62.36%

Precinct	Write-in		Total Votes
0262 GLENVIEW	8	0.53%	1,519
0279 GROVES	6	0.36%	1,665
0307 HOHOKAM PARK	5	0.61%	824
0365 LEHI	3	0.34%	873
0383 LOS ALAMOS	3	0.26%	1,167
0419 MESA VISTA	6	0.50%	1,193
0516 PORTER	1	0.10%	989
0668 TIERRA ESTE	2	0.24%	833
0721 WESTWOOD	7	0.72%	975
Mesa Dist 1 - Total	59	0.36%	16,442
Mesa Dist 2			
0111 CITRUS GARDENS	8	0.63%	1,269
0112 CITRUS GROVES	6	0.36%	1,666
0222 ENID PARK	3	0.20%	1,493
0223 ENTZ	3	0.26%	1,175
0275 GREENFIELD PARK	9	0.45%	1,984
0287 HARMONY PARK	7	0.47%	1,491
0503 PILGRIM	8	0.42%	1,911
0566 SAN MICHELLE	6	0.33%	1,827
0634 STRADA	0	0.00%	27
0642 SUN TRAILS	12	0.72%	1,656
0688 VALENCIA GROVES	4	0.37%	1,093
Mesa Dist 2 - Total	66	0.42%	15,592
Mesa Dist 3			
0063 BUCKLEY	5	0.72%	693
0091 CARRIAGE LANE	4	0.39%	1,021
0154 CRISMON	6	0.36%	1,664
0194 DOBSON RANCH	4	0.22%	1,788
0227 ESQUIRE	7	0.66%	1,062
0289 HARRIS	1	0.36%	275
0324 INDIAN SPRINGS	4	0.41%	964
0381 LONGMORE	4	1.27%	314
0457 OLD WEST	8	0.91%	882

Precinct	Registered Voters	Undervotes	Overvotes
0543 RIVERVIEW	3,619	62	0
0708 WATER WORKS	3,533	90	2
0743 WOODGLEN	3,947	107	2
Mesa Dist 3 - Total	43,716	994	8
Mesa Dist 4			
0098 CENTENNIAL	2,189	32	0
0118 CLOVER	1,426	14	1
0217 ELLSWORTH PARK	2,456	40	0
0281 GUERRERO	3,737	55	1
0296 HERITAGE	4,033	73	0
0346 KLEINMAN	5,693	77	1
0409 MCAFEE PLACE	1,472	22	0
0417 MESA GRAND	1,477	34	0
0418 MESA LINDA	2,941	42	0
0450 OAK PARK	1,283	19	0
0471 PALM GARDENS	527	6	0
0496 PENNY LANE	1,461	24	0
0532 REED PARK	1,732	28	0
Mesa Dist 4 - Total	30,427	466	3
Mesa Dist 5			
0022 APACHE	0	0	0
0024 APACHE WELLS	4,951	135	0
0038 AZTEC SPRINGS	4,518	124	1
0074 CALYPSO	2,985	105	0
0155 CROCUS	1,855	48	0
0163 DALLAS	223	9	0
0232 FALCON HILL	5,860	150	1
0233 FENIMORE	4,093	113	0
0243 FREMONT	2,636	54	0
0252 GENE AUTRY	2,923	53	0
0294 HAWES	132	2	0
0298 HERMOSA VISTA	3,433	101	0
0359 LAS SENDAS	5,098	145	0

Precinct	FARNSWORT	(NON)	(NON)	
0543 RIVERVIEW	320	32.79%	653	66.91%
0708 WATER WORKS	354	30.84%	788	68.64%
0743 WOODGLEN	380	31.02%	839	68.49%
Mesa Dist 3 - Total	3,839	31.96%	8,115	67.56%
Mesa Dist 4				
0098 CENTENNIAL	215	35.77%	384	63.89%
0118 CLOVER	129	36.13%	227	63.59%
0217 ELLSWORTH PARK	262	42.05%	361	57.95%
0281 GUERRERO	276	37.65%	454	61.94%
0296 HERITAGE	297	33.71%	579	65.72%
0346 KLEINMAN	407	36.18%	712	63.29%
0409 MCAFEE PLACE	130	40.75%	187	58.62%
0417 MESA GRAND	143	31.36%	313	68.64%
0418 MESA LINDA	239	34.34%	449	64.51%
0450 OAK PARK	73	33.33%	145	66.21%
0471 PALM GARDENS	53	41.73%	72	56.69%
0496 PENNY LANE	103	33.01%	206	66.03%
0532 REED PARK	133	34.19%	253	65.04%
Mesa Dist 4 - Total	2,460	35.98%	4,342	63.50%
Mesa Dist 5				
0022 APACHE	0		0	
0024 APACHE WELLS	640	30.46%	1,454	69.21%
0038 AZTEC SPRINGS	516	32.27%	1,077	67.35%
0074 CALYPSO	449	35.95%	795	63.65%
0155 CROCUS	286	39.34%	439	60.39%
0163 DALLAS	29	43.28%	38	56.72%
0232 FALCON HILL	768	34.24%	1,468	65.45%
0233 FENIMORE	482	32.07%	1,018	67.73%
0243 FREMONT	338	36.42%	583	62.82%
0252 GENE AUTRY	386	34.62%	726	65.11%
0294 HAWES	12	33.33%	24	66.67%
0298 HERMOSA VISTA	476	31.78%	1,019	68.02%

28.57%

598

1,486 71.00%

Ę

0359 LAS SENDAS

Precinct	Write-in		Total Votes
0543 RIVERVIEW	3	0.31%	976
0708 WATER WORKS	6	0.52%	1,148
0743 WOODGLEN	6	0.49%	1,225
Mesa Dist 3 - Total	58	0.48%	12,012
Mesa Dist 4			
0098 CENTENNIAL	2	0.33%	601
0118 CLOVER	1	0.28%	357
0217 ELLSWORTH PARK	0	0.00%	623
0281 GUERRERO	3	0.41%	733
0296 HERITAGE	5	0.57%	881
0346 KLEINMAN	6	0.53%	1,125
0409 MCAFEE PLACE	2	0.63%	319
0417 MESA GRAND	0	0.00%	456
0418 MESA LINDA	8	1.15%	696
0450 OAK PARK	1	0.46%	219
0471 PALM GARDENS	2	1.57%	127
0496 PENNY LANE	3	0.96%	312
0532 REED PARK	3	0.77%	389
Mesa Dist 4 - Total	36	0.53%	6,838
Mesa Dist 5			
0022 APACHE	0		0
0024 APACHE WELLS	7	0.33%	2,101
0038 AZTEC SPRINGS	6	0.38%	1,599
0074 CALYPSO	5	0.40%	1,249
0155 CROCUS	2	0.28%	727
0163 DALLAS	0	0.00%	67
0232 FALCON HILL	7	0.31%	2,243
0233 FENIMORE	3	0.20%	1,503
0243 FREMONT	7	0.75%	928
0252 GENE AUTRY	3	0.27%	1,115
0294 HAWES	0	0.00%	36
0298 HERMOSA VISTA	3	0.20%	1,498
0359 LAS SENDAS	9	0.43%	2,093

Precinct	Registered Voters	Undervotes	Overvotes
0379 LONGBOW	2,690	61	0
0468 PAINTED MOUNTAIN	2,485	58	0
0529 RED MOUNTAIN	3,851	107	0
0672 TONTO	4,560	80	0
0729 WIER	1,392	43	0
Mesa Dist 5 - Total	53,685	1,388	2
Mesa Dist 6			
0035 AUGUSTA RANCH	3,661	82	0
0053 BLOOM	1,242	15	0
0083 CANYON RIM	3,735	84	0
0178 DESERT HAVEN	5,441	142	0
0210 EASTMARK	2,210	52	0
0211 EASTRIDGE	3,147	79	1
0226 ESCONDIDO	4,796	80	2
0265 GOLDEN HILLS	4,894	108	0
0372 LOBO	3,143	72	0
0455 OASIS	5,687	176	0
0467 OVAL	3,326	111	0
0488 PARKWOOD	4,084	89	0
0517 PORTOBELLO	5,094	150	0
0568 SAN MONTEGO	305	7	0
0650 SUNLAND VILLAGE	6,054	185	0
0735 WILLIAMS FIELD	3,034	67	0
Mesa Dist 6 - Total	59,853	1,499	3
CITY BY DISTRICT - Total	278,869	6,157	39

Precinct	FARNSWORTH, VERL	(NON)	GILES, JOHN (NON)	
0379 LONGBOW	347	33.37%	689	66.25%
0468 PAINTED MOUNTAIN	337	32.37%	701	67.34%
0529 RED MOUNTAIN	528	32.59%	1,087	67.10%
0672 TONTO	558	34.23%	1,065	65.34%
0729 WIER	184	33.52%	365	66.48%
Mesa Dist 5 - Total	6,934	32.96%	14,034	66.70%
Mesa Dist 6				
0035 AUGUSTA RANCH	319	30.01%	739	69.52%
0053 BLOOM	106	33.54%	210	66.46%
0083 CANYON RIM	369	34.42%	699	65.21%
0178 DESERT HAVEN	579	33.45%	1,147	66.26%
0210 EASTMARK	214	29.32%	513	70.27%
0211 EASTRIDGE	337	41.97%	461	57.41%
0226 ESCONDIDO	456	37.22%	766	62.53%
0265 GOLDEN HILLS	406	32.77%	831	67.07%
0372 LOBO	313	33.16%	627	66.42%
0455 OASIS	876	35.19%	1,606	64.52%
0467 OVAL	444	27.94%	1,139	71.68%
0488 PARKWOOD	441	34.37%	838	65.32%
0517 PORTOBELLO	555	35.19%	1,020	64.68%
0568 SAN MONTEGO	31	35.63%	55	63.22%
0650 SUNLAND VILLAGE	813	35.33%	1,475	64.10%
0735 WILLIAMS FIELD	330	36.26%	577	63.41%
Mesa Dist 6 - Total	6,589	34.04%	12,703	65.62%
CITY BY DISTRICT - Total	30,452	33.36%	60,473	66.25%

Precinct	Write-in		Total Votes
0379 LONGBOW	4	0.38%	1,040
0468 PAINTED MOUNTAIN	3	0.29%	1,041
0529 RED MOUNTAIN	5	0.31%	1,620
0672 TONTO	7	0.43%	1,630
0729 WIER	0	0.00%	549
Mesa Dist 5 - Total	71	0.34%	21,039
Mesa Dist 6			
0035 AUGUSTA RANCH	5	0.47%	1,063
0053 BLOOM	0	0.00%	316
0083 CANYON RIM	4	0.37%	1,072
0178 DESERT HAVEN	5	0.29%	1,731
0210 EASTMARK	3	0.41%	730
0211 EASTRIDGE	5	0.62%	803
0226 ESCONDIDO	3	0.24%	1,225
0265 GOLDEN HILLS	2	0.16%	1,239
0372 LOBO	4	0.42%	944
0455 OASIS	7	0.28%	2,489
0467 OVAL	6	0.38%	1,589
0488 PARKWOOD	4	0.31%	1,283
0517 PORTOBELLO	2	0.13%	1,577
0568 SAN MONTEGO	1	1.15%	87
0650 SUNLAND VILLAGE	13	0.56%	2,301
0735 WILLIAMS FIELD	3	0.33%	910
Mesa Dist 6 - Total	67	0.35%	19,359
CITY BY DISTRICT - Total	357	0.39%	91,282

Mesa Dist 1-Councilmember (Vote for 1) **** - Insufficient Turnout to Protect Voter Privacy

Precinct	Registered Voters	Undervotes	Overvotes
СІТҮ			
Mesa			
0026 ARBOLEDA	4,002	159	0
0080 CANDLELIGHT	4,774	292	3
0147 COVINA	3,187	144	0
0203 DUKE	2,838	170	0
0231 FAIRWAY	2,530	97	2
0262 GLENVIEW	3,690	252	1
0279 GROVES	4,573	274	0
0307 HOHOKAM PARK	3,080	119	1
0365 LEHI	2,577	79	1
0383 LOS ALAMOS	3,193	177	0
0419 MESA VISTA	3,581	195	1
0516 PORTER	2,983	122	1
0668 TIERRA ESTE	2,228	110	0
0721 WESTWOOD	3,048	67	0
Mesa - Total	46,284	2,257	10
CITY - Total	46,284	2,257	10
CITY BY DISTRICT			
Mesa Dist 1			
0026 ARBOLEDA	4,002	159	0
0080 CANDLELIGHT	4,774	292	3
0147 COVINA	3,187	144	0
0203 DUKE	2,838	170	0
0231 FAIRWAY	2,530	97	2
0262 GLENVIEW	3,690	252	1
0279 GROVES	4,573	274	0
0307 HOHOKAM PARK	3,080	119	1
0365 LEHI	2,577	79	1
0383 LOS ALAMOS	3,193	177	0

Precinct	FREEMAN, MARK (NON)		RAY, DANNY (NON)	
CITY				
Mesa				
0026 ARBOLEDA	1,007	69.93%	425	29.51%
0080 CANDLELIGHT	1,224	69.47%	532	30.19%
0147 COVINA	771	66.12%	389	33.36%
0203 DUKE	596	71.21%	239	28.55%
0231 FAIRWAY	492	70.29%	206	29.43%
0262 GLENVIEW	987	74.15%	340	25.54%
0279 GROVES	966	65.71%	499	33.95%
0307 HOHOKAM PARK	482	64.35%	260	34.71%
0365 LEHI	592	70.14%	248	29.38%
0383 LOS ALAMOS	738	70.35%	307	29.27%
0419 MESA VISTA	630	57.48%	457	41.70%
0516 PORTER	586	64.18%	325	35.60%
0668 TIERRA ESTE	539	71.49%	212	28.12%
0721 WESTWOOD	655	70.35%	270	29.00%
Mesa - Total	10,265	68.24%	4,709	31.31%
CITY - Total	10,265	68.24%	4,709	31.31%
CITY BY DISTRICT				
Mesa Dist 1				
0026 ARBOLEDA	1,007	69.93%	425	29.51%
0080 CANDLELIGHT	1,224	69.47%	532	30.19%
0147 COVINA	771	66.12%	389	33.36%
0203 DUKE	596	71.21%	239	28.55%
0231 FAIRWAY	492	70.29%	206	29.43%
0262 GLENVIEW	987	74.15%	340	25.54%
0279 GROVES	966	65.71%	499	33.95%
0307 HOHOKAM PARK	482	64.35%	260	34.71%
0365 LEHI	592	70.14%	248	29.38%
0383 LOS ALAMOS	738	70.35%	307	29.27%

Precinct	Write-in		Total Votes
СІТҮ			
Mesa			
0026 ARBOLEDA	8	0.56%	1,440
0080 CANDLELIGHT	6	0.34%	1,762
0147 COVINA	6	0.51%	1,166
0203 DUKE	2	0.24%	837
0231 FAIRWAY	2	0.29%	700
0262 GLENVIEW	4	0.30%	1,331
0279 GROVES	5	0.34%	1,470
0307 HOHOKAM PARK	7	0.93%	749
0365 LEHI	4	0.47%	844
0383 LOS ALAMOS	4	0.38%	1,049
0419 MESA VISTA	9	0.82%	1,096
0516 PORTER	2	0.22%	913
0668 TIERRA ESTE	3	0.40%	754
0721 WESTWOOD	6	0.64%	931
Mesa - Total	68	0.45%	15,042
CITY - Total	68	0.45%	15,042
CITY BY DISTRICT			
Mesa Dist 1			
0026 ARBOLEDA	8	0.56%	1,440
0080 CANDLELIGHT	6	0.34%	1,762
0147 COVINA	6	0.51%	1,166
0203 DUKE	2	0.24%	837
0231 FAIRWAY	2	0.29%	700
0262 GLENVIEW	4	0.30%	1,331
0279 GROVES	5	0.34%	1,470
0307 HOHOKAM PARK	7	0.93%	749
0365 LEHI	4	0.47%	844
0383 LOS ALAMOS	4	0.38%	1,049

Precinct	Registered Voters	Undervotes	Overvotes
Precinct	~ >	D	0
0419 MESA VISTA	3,581	195	1
0516 PORTER	2,983	122	1
0668 TIERRA ESTE	2,228	110	0
0721 WESTWOOD	3,048	67	0
Mesa Dist 1 - Total	46,284	2,257	10
CITY BY DISTRICT - Total	46,284	2,257	10

Precinct	FREEMAN, MARK (NON)		RAY, DANNY (NON)	
0419 MESA VISTA	630	57.48%	457	41.70%
0516 PORTER	586	64.18%	325	35.60%
0668 TIERRA ESTE	539	71.49%	212	28.12%
0721 WESTWOOD	655	70.35%	270	29.00%
Mesa Dist 1 - Total	10,265	68.24%	4,709	31.31%
CITY BY DISTRICT - Total	10,265	68.24%	4,709	31.31%

Precinct	Write-in		Total Votes
0419 MESA VISTA	9	0.82%	1,096
0516 PORTER	2	0.22%	913
0668 TIERRA ESTE	3	0.40%	754
0721 WESTWOOD	6	0.64%	931
Mesa Dist 1 - Total	68	0.45%	15,042
CITY BY DISTRICT - Total	68	0.45%	15,042

Mesa Dist 2-Councilmember (Vote for 1) **** - Insufficient Turnout to Protect Voter Privacy

Precinct	Registered Voters	Undervotes	Overvotes
СІТҮ			
Mesa			
0111 CITRUS GARDENS	3,684	117	1
0112 CITRUS GROVES	4,527	145	5
0222 ENID PARK	3,542	118	6
0223 ENTZ	3,134	84	2
0275 GREENFIELD PARK	5,754	123	4
0287 HARMONY PARK	4,644	105	5
0503 PILGRIM	5,882	166	4
0566 SAN MICHELLE	5,319	147	5
0634 STRADA	81	0	0
0642 SUN TRAILS	5,039	103	6
0688 VALENCIA GROVES	3,298	59	3
Mesa - Total	44,904	1,167	41
CITY - Total	44,904	1,167	41
CITY BY DISTRICT			
Mesa Dist 2			
0111 CITRUS GARDENS	3,684	117	1
0112 CITRUS GROVES	4,527	145	5
0222 ENID PARK	3,542	118	6
0223 ENTZ	3,134	84	2
0275 GREENFIELD PARK	5,754	123	4
0287 HARMONY PARK	4,644	105	5
0503 PILGRIM	5,882	166	4
0566 SAN MICHELLE	5,319	147	5
0634 STRADA	81	0	0
0642 SUN TRAILS	5,039	103	6
0688 VALENCIA GROVES	3,298	59	3
Mesa Dist 2 - Total	44,904	1,167	41
CITY BY DISTRICT - Total	44,904	1,167	41

Precinct	SPILSBURY, JULIE (NON)		WHITTAKER, JEREMY	(NON)
CITY				
Mesa				
0111 CITRUS GARDENS	700	55.64%	552	43.88%
0112 CITRUS GROVES	884	53.84%	754	45.92%
0222 ENID PARK	783	53.59%	676	46.27%
0223 ENTZ	702	61.20%	443	38.62%
0275 GREENFIELD PARK	1,029	52.23%	935	47.46%
0287 HARMONY PARK	755	51.61%	706	48.26%
0503 PILGRIM	1,085	58.02%	781	41.76%
0566 SAN MICHELLE	965	54.21%	813	45.67%
0634 STRADA	21	77.78%	6	22.22%
0642 SUN TRAILS	968	58.92%	666	40.54%
0688 VALENCIA GROVES	594	54.55%	494	45.36%
Mesa - Total	8,486	55.28%	6,826	44.47%
CITY - Total	8,486	55.28%	6,826	44.47%
CITY BY DISTRICT				
Mesa Dist 2				
0111 CITRUS GARDENS	700	55.64%	552	43.88%
0112 CITRUS GROVES	884	53.84%	754	45.92%
0222 ENID PARK	783	53.59%	676	46.27%
0223 ENTZ	702	61.20%	443	38.62%
0275 GREENFIELD PARK	1,029	52.23%	935	47.46%
0287 HARMONY PARK	755	51.61%	706	48.26%
0503 PILGRIM	1,085	58.02%	781	41.76%
0566 SAN MICHELLE	965	54.21%	813	45.67%
0634 STRADA	21	77.78%	6	22.22%
0642 SUN TRAILS	968	58.92%	666	40.54%
0688 VALENCIA GROVES	594	54.55%	494	45.36%
Mesa Dist 2 - Total	8,486	55.28%	6,826	44.47%
CITY BY DISTRICT - Total	8,486	55.28%	6,826	44.47%

Precinct	Write-in		Total Votes
CITY			
Mesa			
0111 CITRUS GARDENS	6	0.48%	1,258
0112 CITRUS GROVES	4	0.24%	1,642
0222 ENID PARK	2	0.14%	1,461
0223 ENTZ	2	0.17%	1,147
0275 GREENFIELD PARK	6	0.30%	1,970
0287 HARMONY PARK	2	0.14%	1,463
0503 PILGRIM	4	0.21%	1,870
0566 SAN MICHELLE	2	0.11%	1,780
0634 STRADA	0	0.00%	27
0642 SUN TRAILS	9	0.55%	1,643
0688 VALENCIA GROVES	1	0.09%	1,089
Mesa - Total	38	0.25%	15,350
CITY - Total	38	0.25%	15,350
CITY BY DISTRICT			
Mesa Dist 2			
0111 CITRUS GARDENS	6	0.48%	1,258
0112 CITRUS GROVES	4	0.24%	1,642
0222 ENID PARK	2	0.14%	1,461
0223 ENTZ	2	0.17%	1,147
0275 GREENFIELD PARK	6	0.30%	1,970
0287 HARMONY PARK	2	0.14%	1,463
0503 PILGRIM	4	0.21%	1,870
0566 SAN MICHELLE	2	0.11%	1,780
0634 STRADA	0	0.00%	27
0642 SUN TRAILS	9	0.55%	1,643
0688 VALENCIA GROVES	1	0.09%	1,089
Mesa Dist 2 - Total	38	0.25%	15,350
CITY BY DISTRICT - Total	38	0.25%	15,350

Mesa Dist 3-Councilmember (Vote for 1) **** - Insufficient Turnout to Protect Voter Privacy

Precinct	Registered Voters	Undervotes	Overvotes
СІТҮ			
Mesa			
0063 BUCKLEY	2,957	111	0
0091 CARRIAGE LANE	3,192	222	0
0154 CRISMON	4,798	372	0
0194 DOBSON RANCH	5,119	391	0
0227 ESQUIRE	4,845	174	0
0289 HARRIS	1,149	52	0
0324 INDIAN SPRINGS	5,326	157	0
0381 LONGMORE	1,666	64	0
0457 OLD WEST	3,565	138	0
0543 RIVERVIEW	3,619	177	0
0708 WATER WORKS	3,533	229	0
0743 WOODGLEN	3,947	264	0
Mesa - Total	43,716	2,351	0
CITY - Total	43,716	2,351	0
CITY BY DISTRICT			
Mesa Dist 3			
0063 BUCKLEY	2,957	111	0
0091 CARRIAGE LANE	3,192	222	0
0154 CRISMON	4,798	372	0
0194 DOBSON RANCH	5,119	391	0
0227 ESQUIRE	4,845	174	0
0289 HARRIS	1,149	52	0
0324 INDIAN SPRINGS	5,326	157	0
0381 LONGMORE	1,666	64	0
0457 OLD WEST	3,565	138	0
0543 RIVERVIEW	3,619	177	0
0708 WATER WORKS	3,533	229	0

Precinct	HEREDIA, FRANCISCO	(NON)	Write-in		Total Votes
СІТҮ					
Mesa					
0063 BUCKLEY	632	98.14%	12	1.86%	644
0091 CARRIAGE LANE	869	96.88%	28	3.12%	897
0154 CRISMON	1,403	98.66%	19	1.34%	1,422
0194 DOBSON RANCH	1,533	98.65%	21	1.35%	1,554
0227 ESQUIRE	944	98.33%	16	1.67%	960
0289 HARRIS	247	98.41%	4	1.59%	251
0324 INDIAN SPRINGS	905	99.34%	6	0.66%	911
0381 LONGMORE	283	98.61%	4	1.39%	287
0457 OLD WEST	785	98.74%	10	1.26%	795
0543 RIVERVIEW	856	99.42%	5	0.58%	861
0708 WATER WORKS	988	97.73%	23	2.27%	1,011
0743 WOODGLEN	1,054	98.50%	16	1.50%	1,070
Mesa - Total	10,499	98.46%	164	1.54%	10,663
CITY - Total	10,499	98.46%	164	1.54%	10,663
CITY BY DISTRICT					
Mesa Dist 3					
0063 BUCKLEY	632	98.14%	12	1.86%	644
0091 CARRIAGE LANE	869	96.88%	28	3.12%	897
0154 CRISMON	1,403	98.66%	19	1.34%	1,422
0194 DOBSON RANCH	1,533	98.65%	21	1.35%	1,554
0227 ESQUIRE	944	98.33%	16	1.67%	960
0289 HARRIS	247	98.41%	4	1.59%	251
0324 INDIAN SPRINGS	905	99.34%	6	0.66%	911
0381 LONGMORE	283	98.61%	4	1.39%	287
0457 OLD WEST	785	98.74%	10	1.26%	795
0543 RIVERVIEW	856	99.42%	5	0.58%	861
0708 WATER WORKS	988	97.73%	23	2.27%	1,011

Precinct	Registered Voters	Undervotes	Overvotes	
0743 WOODGLEN	3,947	264	0	
Mesa Dist 3 - Total	43,716	2,351	0	
CITY BY DISTRICT - Total	43,716	2,351	0	

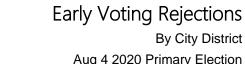
Precinct	A N	(NON)	Write-in		Total Votes
0743 WOODGLEN	1,054	98.50%	16	1.50%	1,070
Mesa Dist 3 - Total	10,499	98.46%	164	1.54%	10,663
CITY BY DISTRICT - Total	10,499	98.46%	164	1.54%	10,663





Precinct/CPC Number	Precinct/CPC Name	Reason	Number Rejected
M1	MESA COUNCIL DIST #1	Bad Signature	8
		Returned Late	91
		No Signature	48
		Bad Signature Total	8
		No Signature Total	48
		Total Rejected	56
		Returned Late Total	91
		Total Rejected + Late	147





CUNT	Flecti			By City District
	LIGON		Aug 4	2020 Primary Election
Dra ain at/CD				
Precinct/CP		Precinct/CPC Name	Reason	Number Rejected
M2		MESA COUNCIL DIST #2	Bad Signature	6
			Returned Late	95
			No Signature	56
			Bad Signature Total	6
			No Signature Total	56

Total Rejected

Returned Late Total

Total Rejected + Late

62

95

157





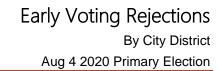
Precinct/CPC Number	Precinct/CPC Name	Reason	Number Rejected
M3	MESA COUNCIL DIST #3	Bad Signature	8
		Returned Late	79
		No Signature	35
		Bad Signature Total	8
		No Signature Total	35
		Total Rejected	43
		Returned Late Total	79
		Total Rejected + Late	122





Precinct/CPC Number	Precinct/CPC Name	Reason	Number Rejected
M4	MESA COUNCIL DIST #4	Bad Signature	4
		Returned Late	62
		No Signature	28
		Bad Signature Total	4
		No Signature Total	28
		Total Rejected	32
		Returned Late Total	62
		Total Rejected + Late	94





Precinct/CPC Number	Precinct/CPC Name	Reason	Number Rejected
M5	MESA COUNCIL DIST #5 Bad Signature Returned Late No Signature	Bad Signature	12
		Returned Late	102
		69	
		Bad Signature Total	12
		No Signature Total	69
		No Signature Total Total Rejected	81
		Returned Late Total	102
		Total Rejected + Late	183





Precinct/CPC Number	Precinct/CPC Name	Reason	Number Rejected
M6	MESA COUNCIL DIST #6	Bad Signature	2
		Returned Late	86
	No Signature	54	
		Bad Signature Total	2
		No Signature Total	54
	Total Rejected	56	
		Returned Late Total	86
		Total Rejected + Late	142





Precinct/CPC Number	Precinct/CPC Name	Reason	Number Rejected
MESA	MESA SUMMARY	Bad Signature Total	40
		No Signature Total	290
		Total Rejected	330
		Returned Late Total	515
		Total Rejected + Late	845



1376 2020-08-04, Maricopa County, Aug 4 2020 Primary Election

		PRECINCT #0024	
Counted	Reason Code	Description	Count
Yes			
	A7	ID ADDRESS DOESN'T MATCH SIGNATURE ROSTER	1
		Total Yes	1
No			
	B12	YOU WERE NOT ELIGIBLE TO VOTE IN THIS ELECTION	3
	B13	YOUR EARLY BALLOT WAS SENT. RETURNED AND COUNTED	1
		Total No	4
		PRECINCT #0024 TOTAL	5
		PRECINCT #0026	
Counted	Reason Code	Description	Count
Yes			
	A7	ID ADDRESS DOESN'T MATCH SIGNATURE ROSTER	1
		Total Yes	1
No			
	B10	YOU ARE NOT REGISTERED TO VOTE	1
	B12	YOU WERE NOT ELIGIBLE TO VOTE IN THIS ELECTION	2
		Total No	3
		PRECINCT #0026 TOTAL	4
		PRECINCT #0035	
Counted	Reason Code	Description	Count
No			
	B12	YOU WERE NOT ELIGIBLE TO VOTE IN THIS ELECTION	3
		Total No	3
		PRECINCT #0035 TOTAL	3

MARICOPA COUNTY Elections Department

1376 2020-08-04, Maricopa County, Aug 4 2020 Primary Election

		PRECINCT #0038	
Counted	Reason Code	Description	Coun
Yes			
	A2	EARLY BALLOT REQUESTED AND NOT RETURNED	1
	A7	ID ADDRESS DOESN'T MATCH SIGNATURE ROSTER	2
		Total Yes	3
No			
	B12	YOU WERE NOT ELIGIBLE TO VOTE IN THIS ELECTION	2
		Total No	2
		PRECINCT #0038 TOTAL	5
		PRECINCT #0074	
Counted	Reason Code	Description	Count
Yes			
	A7	ID ADDRESS DOESN'T MATCH SIGNATURE ROSTER	1
		Total Yes	1
		PRECINCT #0074 TOTAL	1
		PRECINCT #0080	
Counted	Reason Code	Description	Count
Yes			
	A7	ID ADDRESS DOESN'T MATCH SIGNATURE ROSTER	1
		Total Yes	1
		PRECINCT #0080 TOTAL	1
		PRECINCT #0083	
Counted	Reason Code	Description	Count
No			
	B10	YOU ARE NOT REGISTERED TO VOTE	2
	B12	YOU WERE NOT ELIGIBLE TO VOTE IN THIS ELECTION	1
		Total No	3
		PRECINCT #0083 TOTAL	3

1376 2020-08-04, Maricopa County, Aug 4 2020 Primary Election

Me Mesa City

		PRECINCT #0091	
Counted	Reason Code	Description	Count
Yes			
	A7	ID ADDRESS DOESN'T MATCH SIGNATURE ROSTER	2
		Total Yes	2
No			
	B10	YOU ARE NOT REGISTERED TO VOTE	
		Total No	•
		PRECINCT #0091 TOTAL	3
		PRECINCT #0098	
Counted	Reason Code	Description	Coun
Yes			
	A7	ID ADDRESS DOESN'T MATCH SIGNATURE ROSTER	
		Total Yes	•
		PRECINCT #0098 TOTAL	1
		PRECINCT #0111	
Counted	Reason Code	Description	Coun
Yes			
	A1	NEW RESIDENT BALLOT VERIFIED AND ADDRESS UPDATED	1
	A2	EARLY BALLOT REQUESTED AND NOT RETURNED	1
		Total Yes	2
No			
	B10	YOU ARE NOT REGISTERED TO VOTE	
	B12	YOU WERE NOT ELIGIBLE TO VOTE IN THIS ELECTION	
		Total No	2
		PRECINCT #0111 TOTAL	4

MARICOPA COUNTY



1376 2020-08-04, Maricopa County, Aug 4 2020 Primary Election

Me Mesa City

		PRECINCT #0112	
Counted	Reason Code	Description	Count
Yes			
	A7	ID ADDRESS DOESN'T MATCH SIGNATURE ROSTER	1
		Total Yes	1
No			
	B13	YOUR EARLY BALLOT WAS SENT. RETURNED AND COUNTED	1
		Total No	1
		PRECINCT #0112 TOTAL	2
		PRECINCT #0147	
Counted	Reason Code	Description	Count
Yes			
	A7	ID ADDRESS DOESN'T MATCH SIGNATURE ROSTER	1
		Total Yes	1
No			
	B12	YOU WERE NOT ELIGIBLE TO VOTE IN THIS ELECTION	1
		Total No	1
		PRECINCT #0147 TOTAL	2
		PRECINCT #0154	
Counted	Reason Code	Description	Count
No			
	B10	YOU ARE NOT REGISTERED TO VOTE	1
		Total No	1
		PRECINCT #0154 TOTAL	1


MARICOPA COUNTY

1376 2020-08-04, Maricopa County, Aug 4 2020 Primary Election

Me Mesa City

		PRECINCT #0155	
Counted	Reason Code	Description	Count
Yes			
	A1	NEW RESIDENT BALLOT VERIFIED AND ADDRESS UPDATED	1
	A2	EARLY BALLOT REQUESTED AND NOT RETURNED	1
	A7	ID ADDRESS DOESN'T MATCH SIGNATURE ROSTER	1
		Total Yes	3
		PRECINCT #0155 TOTAL	3
		PRECINCT #0178	
Counted	Reason Code	Description	Count
No			
	B12	YOU WERE NOT ELIGIBLE TO VOTE IN THIS ELECTION	1
		Total No	1
		PRECINCT #0178 TOTAL	1
		PRECINCT #0194	
Counted	Reason Code	Description	Count
Yes			
	A2	EARLY BALLOT REQUESTED AND NOT RETURNED	1
	A7	ID ADDRESS DOESN'T MATCH SIGNATURE ROSTER	3
		Total Yes	4
No			
	B10	YOU ARE NOT REGISTERED TO VOTE	2
	B12	YOU WERE NOT ELIGIBLE TO VOTE IN THIS ELECTION	2
		Total No	4
		PRECINCT #0194 TOTAL	8

MARICOPA COUNTY



Me Mesa City

		PRECINCT #0203	
Counted	Reason Code	Description	Count
Yes			
	A1	NEW RESIDENT BALLOT VERIFIED AND ADDRESS UPDATED	1
		Total Yes	1
No			
	B12	YOU WERE NOT ELIGIBLE TO VOTE IN THIS ELECTION	1
		Total No	1
		PRECINCT #0203 TOTAL	2
		PRECINCT #0210	
Counted	Reason Code	Description	Count
No			
	B12	YOU WERE NOT ELIGIBLE TO VOTE IN THIS ELECTION	1
		Total No	1
		PRECINCT #0210 TOTAL	1
		PRECINCT #0211	
Counted	Reason Code	Description	Count
No			
	B12	YOU WERE NOT ELIGIBLE TO VOTE IN THIS ELECTION	1
		Total No	1
		PRECINCT #0211 TOTAL	1
		PRECINCT #0217	
Counted	Reason Code	Description	Count
Yes			
	A2	EARLY BALLOT REQUESTED AND NOT RETURNED	1
		Total Yes	1
No			
	B10	YOU ARE NOT REGISTERED TO VOTE	1
		Total No	1

MARICOPA COUNTY



Me Mesa City

		PRECINCT #0222	
Counted	Reason Code	Description	Count
Yes			
	A7	ID ADDRESS DOESN'T MATCH SIGNATURE ROSTER	1
		Total Yes	1
No			
	B10	YOU ARE NOT REGISTERED TO VOTE	1
		Total No	1
		PRECINCT #0222 TOTAL	2
		PRECINCT #0223	
Counted	Reason Code	Description	Count
Yes			
	A1	NEW RESIDENT BALLOT VERIFIED AND ADDRESS UPDATED	1
	A2	EARLY BALLOT REQUESTED AND NOT RETURNED	1
	A7	ID ADDRESS DOESN'T MATCH SIGNATURE ROSTER	2
		Total Yes	4
Νο			
	B17	CONDITIONAL PROVISIONAL - SUFFICIENT ID NOT PROVIDED BY DEADLINE	1
		Total No	1
		PRECINCT #0223 TOTAL	5
		PRECINCT #0226	
Counted	Reason Code	Description	Count
Yes			
	A2	EARLY BALLOT REQUESTED AND NOT RETURNED	1
		Total Yes	1
No			
	B12	YOU WERE NOT ELIGIBLE TO VOTE IN THIS ELECTION	1
		Total No	1
		PRECINCT #0226 TOTAL	2

MARICOPA COUNTY

1376 2020-08-04, Maricopa County, Aug 4 2020 Primary Election

Me Mesa City

		PRECINCT #0227	
Counted	Reason Code	Description	Coun
Yes			
	A7	ID ADDRESS DOESN'T MATCH SIGNATURE ROSTER	,
		Total Yes	
No			
	B10	YOU ARE NOT REGISTERED TO VOTE	
		Total No	
		PRECINCT #0227 TOTAL	2
		PRECINCT #0231	
Counted	Reason Code	Description	Coun
Yes			
	A7	ID ADDRESS DOESN'T MATCH SIGNATURE ROSTER	
		Total Yes	
No			
	B12	YOU WERE NOT ELIGIBLE TO VOTE IN THIS ELECTION	
		Total No	
		PRECINCT #0231 TOTAL	2
		PRECINCT #0232	
Counted	Reason Code	Description	Coun
Yes			
	A1	NEW RESIDENT BALLOT VERIFIED AND ADDRESS UPDATED	
	A7	ID ADDRESS DOESN'T MATCH SIGNATURE ROSTER	
		Total Yes	
No			
	B10	YOU ARE NOT REGISTERED TO VOTE	
	B17	CONDITIONAL PROVISIONAL - SUFFICIENT ID NOT PROVIDED BY DEADLINE	
		Total No	
		PRECINCT #0232 TOTAL	





MARICOPA COUNTY Elections Department



1376 2020-08-04, Maricopa County, Aug 4 2020 Primary Election

		PRECINCT #0233	
Counted	Reason Code	Description	Count
No			
	B12	YOU WERE NOT ELIGIBLE TO VOTE IN THIS ELECTION	1
		Total No	1
		PRECINCT #0233 TOTAL	1
		PRECINCT #0252	
Counted	Reason Code	Description	Count
Yes			
	A2	EARLY BALLOT REQUESTED AND NOT RETURNED	2
	A7	ID ADDRESS DOESN'T MATCH SIGNATURE ROSTER	1
		Total Yes	3
		PRECINCT #0252 TOTAL	3
		PRECINCT #0262	
Counted	Reason Code	Description	Count
Yes			
	A7	ID ADDRESS DOESN'T MATCH SIGNATURE ROSTER	1
		Total Yes	1
No			
	B10	YOU ARE NOT REGISTERED TO VOTE	1
		Total No	1
		PRECINCT #0262 TOTAL	2



Me Mesa City

Election

		PRECINCT #0265	
Counted	Reason Code	Description	Count
Yes			
	A1	NEW RESIDENT BALLOT VERIFIED AND ADDRESS UPDATED	1
		Total Yes	1
Νο			
	B10	YOU ARE NOT REGISTERED TO VOTE	2
	B12	YOU WERE NOT ELIGIBLE TO VOTE IN THIS ELECTION	2
		Total No	4
		PRECINCT #0265 TOTAL	5
		PRECINCT #0275	
Counted	Reason Code	Description	Count
Yes			
	A1	NEW RESIDENT BALLOT VERIFIED AND ADDRESS UPDATED	1
	A2	EARLY BALLOT REQUESTED AND NOT RETURNED	1
	A7	ID ADDRESS DOESN'T MATCH SIGNATURE ROSTER	1
		Total Yes	3
No			
	B10	YOU ARE NOT REGISTERED TO VOTE	1
	B12	YOU WERE NOT ELIGIBLE TO VOTE IN THIS ELECTION	1
		Total No	2
		PRECINCT #0275 TOTAL	5
		PRECINCT #0279	
Counted	Reason Code	Description	Count
Yes			
	A1	NEW RESIDENT BALLOT VERIFIED AND ADDRESS UPDATED	1
		Total Yes	1
No			
	B12	YOU WERE NOT ELIGIBLE TO VOTE IN THIS ELECTION	1
	B17	CONDITIONAL PROVISIONAL - SUFFICIENT ID NOT PROVIDED BY DEADLINE	1
		Total No	2
		PRECINCT #0279 TOTAL	3



I376 2020-08-04, Maricopa County, Aug 4 2020 Primary Election

		PRECINCT #0281	
Counted	Reason Code	Description	Coun
No			
	B13	YOUR EARLY BALLOT WAS SENT. RETURNED AND COUNTED	1
		Total No	1
		PRECINCT #0281 TOTAL	1
		PRECINCT #0287	
Counted	Reason Code	Description	Count
Yes			
	A6	NAME CHANGE	1
		Total Yes	1
No			
	B10	YOU ARE NOT REGISTERED TO VOTE	1
		Total No	1
		PRECINCT #0287 TOTAL	2
		PRECINCT #0296	
Counted	Reason Code	Description	Count
Νο			
	B13	YOUR EARLY BALLOT WAS SENT. RETURNED AND COUNTED	1
		Total No	1
		PRECINCT #0296 TOTAL	1
		PRECINCT #0298	
Counted	Reason Code	Description	Count
No			
	B13	YOUR EARLY BALLOT WAS SENT. RETURNED AND COUNTED	1
		Total No	1
		PRECINCT #0298 TOTAL	1

1376 2020-08-04, Maricopa County, Aug 4 2020 Primary Election

Me Mesa City

Count

No		•	
NO	B10	YOU ARE NOT REGISTERED TO VOTE	2
	B10 B12	YOU WERE NOT ELIGIBLE TO VOTE IN THIS ELECTION	
		Total No	
		PRECINCT #0307 TOTAL	Ę
		PRECINCT #0324	
Counted	Reason Code	Description	Coun
Yes			
	A1	NEW RESIDENT BALLOT VERIFIED AND ADDRESS UPDATED	1
	A2	EARLY BALLOT REQUESTED AND NOT RETURNED	1
	A7	ID ADDRESS DOESN'T MATCH SIGNATURE ROSTER	1
		Total Yes	3
No			
	B12	YOU WERE NOT ELIGIBLE TO VOTE IN THIS ELECTION	1
	B13	YOUR EARLY BALLOT WAS SENT. RETURNED AND COUNTED	2
		Total No	3
		PRECINCT #0324 TOTAL	6
		PRECINCT #0346	
Counted	Reason Code	Description	Count
Yes			
	A2	EARLY BALLOT REQUESTED AND NOT RETURNED	1
	A7	ID ADDRESS DOESN'T MATCH SIGNATURE ROSTER	2
		Total Yes	3

PRECINCT #0307

Description





Counted Reason Code



1376 2020-08-04, Maricopa County, Aug 4 2020 Primary Election

		PRECINCT #0359	
Counted	Reason Code	Description	Coun
Yes			
	A7	ID ADDRESS DOESN'T MATCH SIGNATURE ROSTER	1
		Total Yes	1
		PRECINCT #0359 TOTAL	1
		PRECINCT #0365	
Counted	Reason Code	Description	Coun
No			
	B10	YOU ARE NOT REGISTERED TO VOTE	1
		Total No	1
		PRECINCT #0365 TOTAL	1
		PRECINCT #0372	
Counted	Reason Code	Description	Coun
Yes			
	A5	REGISTRATION RECEIVED TOO LATE TO BE INCLUDED IN ROSTER	1
		Total Yes	1
No			
	B12	YOU WERE NOT ELIGIBLE TO VOTE IN THIS ELECTION	2
		Total No	2
		PRECINCT #0372 TOTAL	3
		PRECINCT #0379	
Counted	Reason Code	Description	Count
Yes			
	A1	NEW RESIDENT BALLOT VERIFIED AND ADDRESS UPDATED	2
	A7	ID ADDRESS DOESN'T MATCH SIGNATURE ROSTER	1
		Total Yes	3
No			
	B12	YOU WERE NOT ELIGIBLE TO VOTE IN THIS ELECTION	1
		Total No	1



I376 2020-08-04, Maricopa County, Aug 4 2020 Primary Election

		PRECINCT #0381	
Counted	Reason Code	Description	Count
Yes			
	A7	ID ADDRESS DOESN'T MATCH SIGNATURE ROSTER	1
		Total Yes	1
		PRECINCT #0381 TOTAL	1
		PRECINCT #0383	
Counted	Reason Code	Description	Count
Yes			
	A2	EARLY BALLOT REQUESTED AND NOT RETURNED	2
	A7	ID ADDRESS DOESN'T MATCH SIGNATURE ROSTER	1
		Total Yes	3
No			
	B10	YOU ARE NOT REGISTERED TO VOTE	1
	B17	CONDITIONAL PROVISIONAL - SUFFICIENT ID NOT PROVIDED BY DEADLINE	1
		Total No	2
		PRECINCT #0383 TOTAL	5
		PRECINCT #0417	
Counted	Reason Code	Description	Count
No			
	B12	YOU WERE NOT ELIGIBLE TO VOTE IN THIS ELECTION	1
		Total No	1
		PRECINCT #0417 TOTAL	1

1376 2020-08-04, Maricopa County, Aug 4 2020 Primary Election

Me Mesa City

		PRECINCT #0418	
Counted	Reason Code	Description	Count
Yes			
	A2	EARLY BALLOT REQUESTED AND NOT RETURNED	1
		Total Yes	1
No			
	B12	YOU WERE NOT ELIGIBLE TO VOTE IN THIS ELECTION	1
		Total No	1
		PRECINCT #0418 TOTAL	2
		PRECINCT #0450	
Counted	Reason Code	Description	Count
Yes			
	A1	NEW RESIDENT BALLOT VERIFIED AND ADDRESS UPDATED	1
		Total Yes	1
No			
	B12	YOU WERE NOT ELIGIBLE TO VOTE IN THIS ELECTION	1
		Total No	1
		PRECINCT #0450 TOTAL	2
		PRECINCT #0455	
Counted	Reason Code	Description	Count
Yes			
	A7	ID ADDRESS DOESN'T MATCH SIGNATURE ROSTER	1
		Total Yes	1
		PRECINCT #0455 TOTAL	1

MARICOPA COUNTY

1376 2020-08-04, Maricopa County, Aug 4 2020 Primary Election

Me Mesa City

		PRECINCT #0457	
Counted	Reason Code	Description	Count
Yes			
	A1	NEW RESIDENT BALLOT VERIFIED AND ADDRESS UPDATED	1
		Total Yes	1
No			
	B17	CONDITIONAL PROVISIONAL - SUFFICIENT ID NOT PROVIDED BY DEADLINE	1
		Total No	1
		PRECINCT #0457 TOTAL	2
		PRECINCT #0467	
Counted	Reason Code	Description	Count
Yes			
	A1	NEW RESIDENT BALLOT VERIFIED AND ADDRESS UPDATED	1
	A7	ID ADDRESS DOESN'T MATCH SIGNATURE ROSTER	2
		Total Yes	3
No			
	B12	YOU WERE NOT ELIGIBLE TO VOTE IN THIS ELECTION	1
		Total No	1
		PRECINCT #0467 TOTAL	4
		PRECINCT #0468	
Counted	Reason Code	Description	Count
No			
	B12	YOU WERE NOT ELIGIBLE TO VOTE IN THIS ELECTION	1
	B13	YOUR EARLY BALLOT WAS SENT. RETURNED AND COUNTED	1
		Total No	2
		PRECINCT #0468 TOTAL	2

MARICOPA COUNTY

1376 2020-08-04, Maricopa County, Aug 4 2020 Primary Election

Me Mesa City

Count

No			
	B10	YOU ARE NOT REGISTERED TO VOTE	1
	B12	YOU WERE NOT ELIGIBLE TO VOTE IN THIS ELECTION	4
	B13	YOUR EARLY BALLOT WAS SENT. RETURNED AND COUNTED	1
		Total No	6
		PRECINCT #0488 TOTAL	6
		PRECINCT #0503	
Counted	Reason Code	Description	Count
Yes			
	A2	EARLY BALLOT REQUESTED AND NOT RETURNED	1
	A7	ID ADDRESS DOESN'T MATCH SIGNATURE ROSTER	1
		Total Yes	2
No			
	B12	YOU WERE NOT ELIGIBLE TO VOTE IN THIS ELECTION	2
	B17	CONDITIONAL PROVISIONAL - SUFFICIENT ID NOT PROVIDED BY DEADLINE	2
		Total No	4
		PRECINCT #0503 TOTAL	6
		PRECINCT #0517	
Counted	Reason Code	Description	Count
No			
	B10	YOU ARE NOT REGISTERED TO VOTE	2
		Total No	2
		PRECINCT #0517 TOTAL	2



- -

Counted Reason Code

MARICOPA COUNTY Elections Department



PRECINCT #0488

Description

1376 2020-08-04, Maricopa County, Aug 4 2020 Primary Election

Me Mesa City

		PRECINCT #0529	
Counted	Reason Code	Description	Count
Yes			
	A1	NEW RESIDENT BALLOT VERIFIED AND ADDRESS UPDATED	1
	A7	ID ADDRESS DOESN'T MATCH SIGNATURE ROSTER	1
		Total Yes	2
		PRECINCT #0529 TOTAL	2
		PRECINCT #0543	
Counted	Reason Code	Description	Count
Yes			
	A1	NEW RESIDENT BALLOT VERIFIED AND ADDRESS UPDATED	1
		Total Yes	1
No			
	B12	YOU WERE NOT ELIGIBLE TO VOTE IN THIS ELECTION	1
		Total No	1
		PRECINCT #0543 TOTAL	2
		PRECINCT #0566	
Counted	Reason Code	Description	Count
Yes			
	A1	NEW RESIDENT BALLOT VERIFIED AND ADDRESS UPDATED	1
	A7	ID ADDRESS DOESN'T MATCH SIGNATURE ROSTER	2
		Total Yes	3
No			
	B10	YOU ARE NOT REGISTERED TO VOTE	1
	B12	YOU WERE NOT ELIGIBLE TO VOTE IN THIS ELECTION	1
		Total No	2
		PRECINCT #0566 TOTAL	5

MARICOPA COUNTY

Elections Department

PRECINCT #0566 TOTAL



MARICOPA COUNTY **Elections Department**

1376 2020-08-04, Maricopa County, Aug 4 2020 Primary Election

Me Mesa City

		PRECINCT #0642	
Counted	Reason Code	Description	Coun
Yes			
	A1	NEW RESIDENT BALLOT VERIFIED AND ADDRESS UPDATED	1
	A7	ID ADDRESS DOESN'T MATCH SIGNATURE ROSTER	1
		Total Yes	2
No			
	B10	YOU ARE NOT REGISTERED TO VOTE	1
	B12	YOU WERE NOT ELIGIBLE TO VOTE IN THIS ELECTION	1
		Total No	2
		PRECINCT #0642 TOTAL	4
		PRECINCT #0650	
Counted	Reason Code	Description	Count
Yes			
	A2	EARLY BALLOT REQUESTED AND NOT RETURNED	1
	A7	ID ADDRESS DOESN'T MATCH SIGNATURE ROSTER	2
		Total Yes	3
No			
	B13	YOUR EARLY BALLOT WAS SENT. RETURNED AND COUNTED	1
		Total No	1
		PRECINCT #0650 TOTAL	4
		PRECINCT #0668	
Counted	Reason Code	Description	Count
No			
	B12	YOU WERE NOT ELIGIBLE TO VOTE IN THIS ELECTION	1
	B13	YOUR EARLY BALLOT WAS SENT. RETURNED AND COUNTED	1
		Total No	2
		PRECINCT #0668 TOTAL	2

1376 2020-08-04, Maricopa County, Aug 4 2020 Primary Election

Me Mesa City

		PRECINCT #0672	
Counted	Reason Code	Description	Count
Yes			
	A7	ID ADDRESS DOESN'T MATCH SIGNATURE ROSTER	1
		Total Yes	1
No			
	B12	YOU WERE NOT ELIGIBLE TO VOTE IN THIS ELECTION	4
		Total No	4
		PRECINCT #0672 TOTAL	5
		PRECINCT #0688	
Counted	Reason Code	Description	Count
No			
	B12	YOU WERE NOT ELIGIBLE TO VOTE IN THIS ELECTION	2
		Total No	2
		PRECINCT #0688 TOTAL	2
		PRECINCT #0708	
Counted	Reason Code	Description	Count
Yes			
	A7	ID ADDRESS DOESN'T MATCH SIGNATURE ROSTER	1
		Total Yes	1
		PRECINCT #0708 TOTAL	1







MARICOPA COUNTY **Elections Department**

1376 2020-08-04, Maricopa County, Aug 4 2020 Primary

Me Mesa City

Election

		PRECINCT #0735	
Counted	Reason Code	Description	Count
Yes			
	A1	NEW RESIDENT BALLOT VERIFIED AND ADDRESS UPDATED	2
	A2	EARLY BALLOT REQUESTED AND NOT RETURNED	1
		Total Yes	3
No			
	B10	YOU ARE NOT REGISTERED TO VOTE	1
	B12	YOU WERE NOT ELIGIBLE TO VOTE IN THIS ELECTION	2
		Total No	3
		PRECINCT #0735 TOTAL	6
		PRECINCT #0743	
Counted	Reason Code	Description	Count
Yes			
	A7	ID ADDRESS DOESN'T MATCH SIGNATURE ROSTER	1
		Total Yes	1
		PRECINCT #0743 TOTAL	1



MARICOPA COUNTY Elections Department

1376 2020-08-04, Maricopa County, Aug 4 2020 Primary Election

Me Mesa City

SUMMARY - ALL PRECINCTS

Counted	Reason Code	Description	Count
Yes			
	A1	NEW RESIDENT BALLOT VERIFIED AND ADDRESS UPDATED	20
	A2	EARLY BALLOT REQUESTED AND NOT RETURNED	18
	A5	REGISTRATION RECEIVED TOO LATE TO BE INCLUDED IN ROSTER	1
	A6	NAME CHANGE	1
	A7	ID ADDRESS DOESN'T MATCH SIGNATURE ROSTER	44
		Total Yes	84
No			
	B10	YOU ARE NOT REGISTERED TO VOTE	28
	B12	YOU WERE NOT ELIGIBLE TO VOTE IN THIS ELECTION	56
	B13	YOUR EARLY BALLOT WAS SENT. RETURNED AND COUNTED	11
	B17	CONDITIONAL PROVISIONAL - SUFFICIENT ID NOT PROVIDED BY DEADLINE	7
		Total No	102
		Cumulative Total:	186