

Mesa Moves Transportation Program

June 4, 2020

RJ Zeder, Transportation Erik Guderian, Transportation Scott Butler, Office of Management & Budget



Regional Roadway Improvements



Arterial Road Reconstruction





Active Transportation



MESA MOVES Regional Roadway Improvements

A transportation project serving regional transportation needs. Also includes City's reimbursement for upsizing on developer-driven roadway projects (City Share Program).

Staff has identified 10 priority projects

Examples: Signal Butte: Williams Field to Germann

Broadway Road: Mesa Dr to Stapley

Est. Cost of Regional Roadway Improvements \$97.0M

Est. Reimbursement for Regional Roadways \$63.3M



The complete rebuild of the street at the end of its scheduled life. Reconstruction will include the removal and replacement of roadway subgrade materials and asphalt layer.

Examples: Greenfield Road; Southern to Brown

Southern Avenue; Alma School to Extension

Est. Cost of Arterial Reconstruction Projects

\$45.0M



Any self-propelled, human-powered mode of transportation such as walking or cycling. Example project types include shared-use pathways along canals/freeways, separated bike lanes and enhanced pedestrian improvements.

Est. Cost of Active Transportation Projects \$20.0M







Transportation Program

Mesa Moves

Regional Roadway Improvements

\$97.0M

Mesa Moves

Arterial Road Reconstruction

\$45.0M

Mesa Moves

Active Transportation

\$20.0M

Total

\$162.0M



Transportation Program

• **Leverage \$100.0M** bond authorization to complete significant roadway improvements.

 Apply \$62.0M of regional reimbursements to Mesa projects connecting people to places.

• **Deliver \$162.0M** Program:

Mesa Moves Regional Roadway Improvements

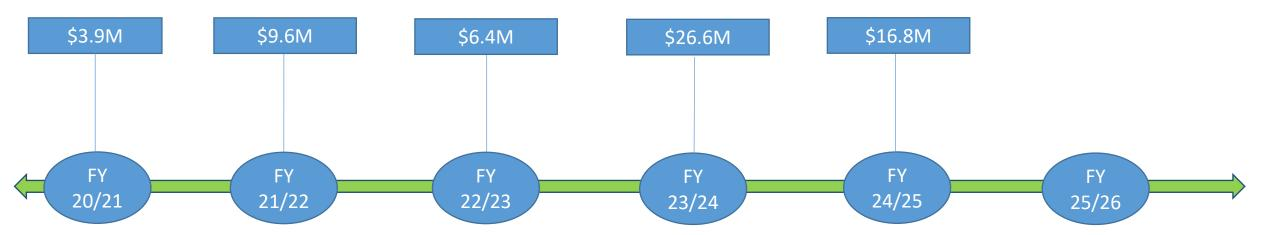
Mesa Moves Arterial Reconstruction

Mesa Moves Active Transportation



ALCP Reimbursement Schedule

MAG's Arterial Lifecycle Plan (ALCP) allows City's to leverage regional sales tax dollars to widen existing streets, improve intersections, and construct new arterial segments. The timeline below reflects the current schedules for reimbursements included in the Mesa Moves Transportation program. The timeline below reflects \$63.3M of regional reimbursements.





Factors in Schedule Development

- Multi-year bond program (2021 2026) to manage voter authorization
- Planning for joint utility improvements
- Planning for federal / regional requirements
- Ensure available funding to support the operation/maintenance impact



Planning for Utility Needs

Many roadway projects require utility improvements also be completed

Additional funding will need to be identified within the Utilities program for *Mesa Moves* projects

Schedule may be impacted by evolving needs and availability of funding for utility improvements





Federal / Regional Requirements

Two projects have federal requirements that will add an additional 12-18 month to the project schedule.

Signal Butte Road: Williams Field to Germann

Elliot Road: Ellsworth to Sossman

Project Type	Year 1	Year 2	Year 3	Year 4	Year 5
Typical Roadway					
Project					
Federal					
Roadway					
Project					
	Design	Right-of-Way	/ Easements	Construction	

To advance the program, two projects are currently under design:

Signal Butte: Williams Field to Germann

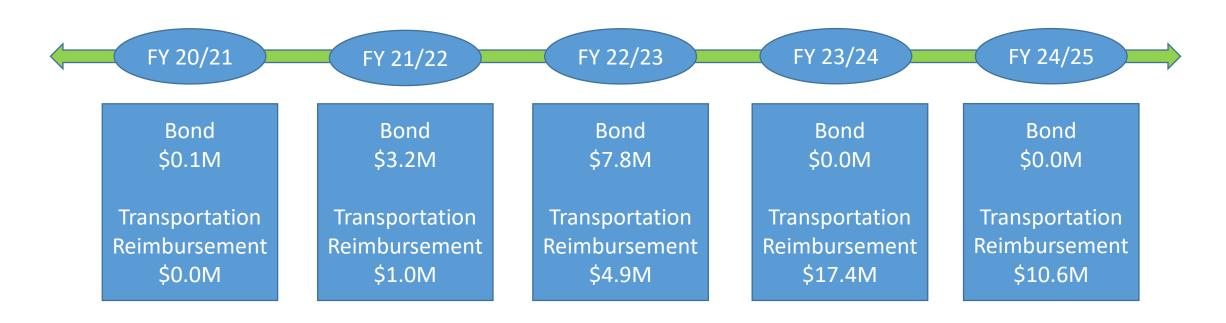
Broadway Road: Mesa Dr to Stapley

The complexities of the design and right-of-way/easement acquisition process may result in project schedules shifting

Staff will update City Council regarding schedule after fall election



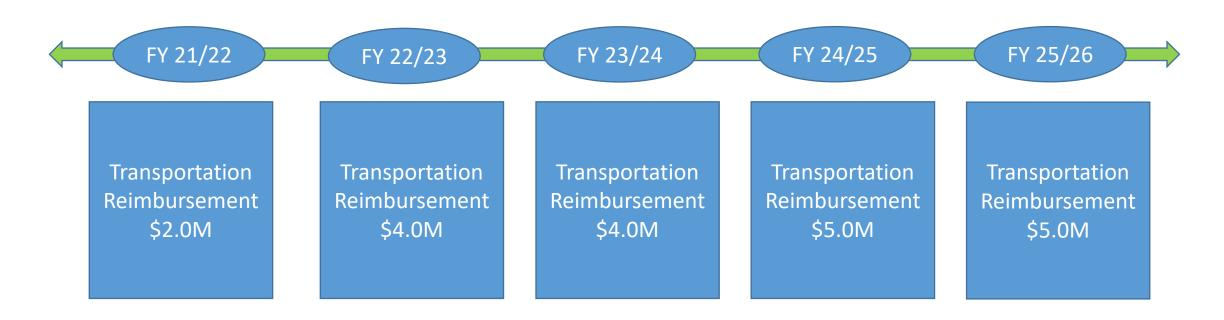
The Transportation Dept maintains arterial roadways based on established industry standards for pavement condition. The Mesa Moves Transportation Program would provide \$45.0M to reconstruct arterials across the City.



MESA MOVES Active Transportation

Work with the community to solicit feedback.

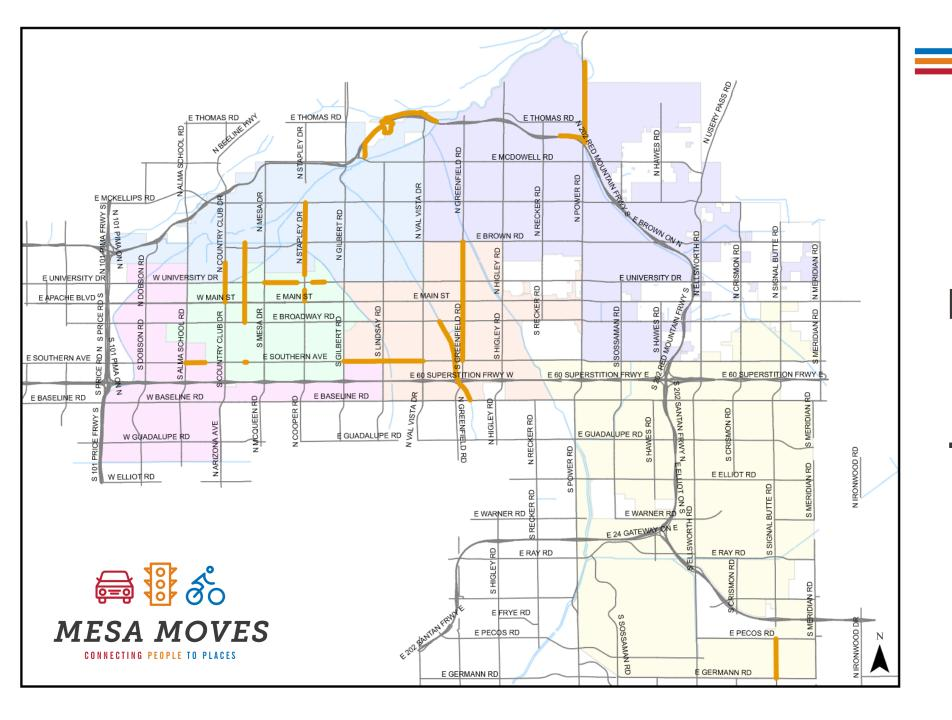
Identify multi-modal projects that connect people to places.



Questions?



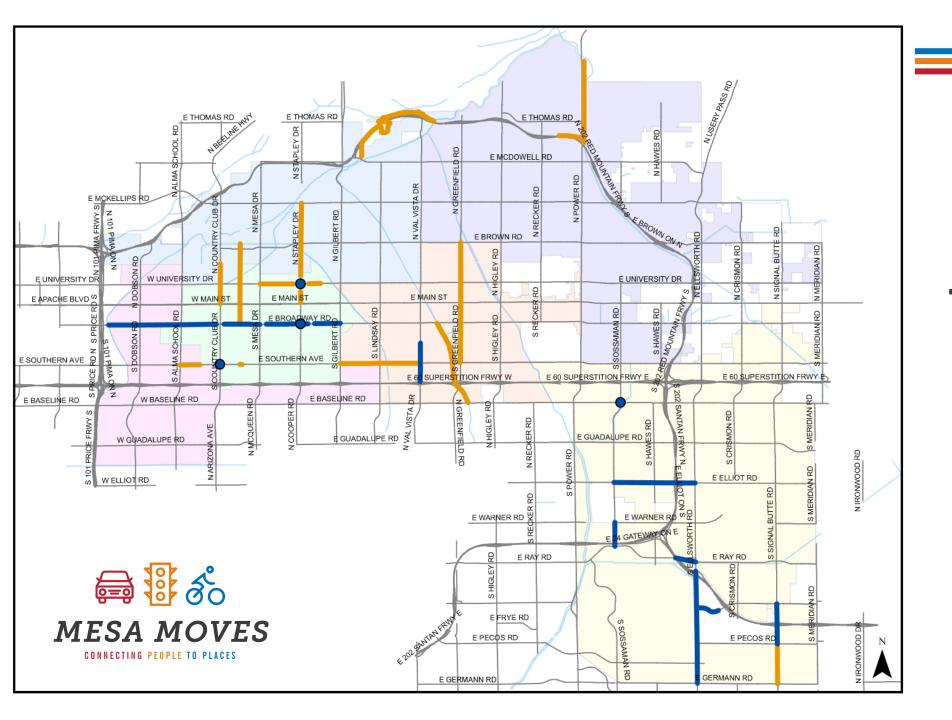
Transportation Program



Potential Arterial Reconstruction & Active Transportation Projects

E MCDOWELL RD E BROWN RD E UNIVERSITY DR E MAIN ST E MAIN ST E BROADWAY RD E SOUTHERN AVE ₽ SOUTHERN AVE SUPERSTITION FRWY W E 60 SUPERSTITION FRWY E E 60 SUPERSTITION FRWY E BASELINE RD E BASELINE RD E GUADALUPE RD ₹ E GUADALUPE RD !! N IRONWOOD RD E ELLIOT RD W ELLIOT RD E WARNER RD SQ E WARNER RD 및 E RAY RD E RAY RD E FRYE RD **MESA MOVES** E PECOS RI E PECOS RD E GERMANN RD GERMANN RD

Regional Roadway Improvements



Potential Mesa Moves Transportation Program