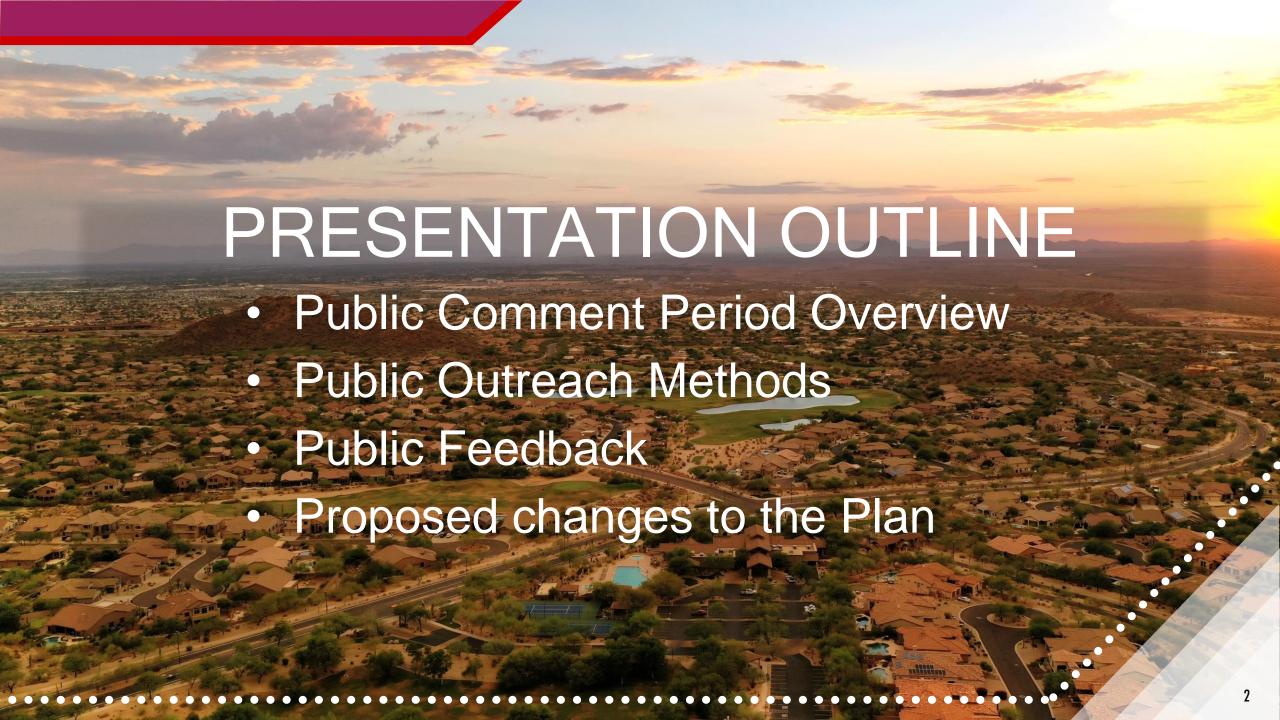




2050 General Plan Update

Rachel Nettles, AICP
Assistant Planning Director

Jeff Robbins, CEcD Project Manager



PUBLC COMMENT PERIOD

- 60 days comment period
 - Required by Arizona State Statute
 - January 4th March 4th
- Provided opportunity for the public to comment on the draft Plan
- Included a review opportunity for all neighboring jurisdictions and key state organizations



HOW DID WE REACH THE COMMUNITY?

- Social Media Posts (English and Spanish):
 - Facebook
 - Instagram
 - Twitter
 - LinkedIn
 - Nextdoor
- Paid Advertisements:
 - East Valley Tribune
 - Nextdoor
 - Facebook (English and Spanish)
 - Prensa Arizona (Spanish)
- Project Website

Newsletters:

- Peachjar
- City newsletter
- Community services newsletter
- Called largest HOAs in City and sent them text for newsletters

Email:

- Community Services registered neighborhood list
- Community catalysts

In-person Presence:

- Three library booths (Main, Dobson, Red Mountain)
- 6 open houses
- City Council, Board and Commission presentations
- Neighborhood meetings

PARTICIPATION NUMBERS

For the Draft Plan, over 5,500 community members engaged, and 10,000 people visited the website*

| MEETING/EVENT | DATE | ATTENDANCE/ RESPONSES |
|---|--------------------------|--|
| Las Sendas Community Association Roundtable | 2/7/24 | 12 |
| Mesa Grande (3 meetings) | 2/15/24, 2/20/24, 3/4/24 | 5 |
| Downtown Mesa Association | 1/17/24 | 8 |
| Draft Plan Showcase Event - District 2 | 2/22/24 | 5 |
| Draft Plan Showcase Event - District 1 | 2/23/24 | 8 |
| Draft Plan Showcase Event - District 3 | 2/24/24 | 25 |
| Draft Plan Showcase Event - District 5 | 2/29/24 | 30 |
| Draft Plan Showcase Event - District 6 | 3/1/24 | 3 |
| Draft Plan Showcase Event - District 4 | 3/2/24 | 12 |
| Online Questionnaire #4 | 1/4/2024 - 3/4/2024 | ~190 |
| ZenCity Survey | 1/3/2024 - 2/7/2024 | 842 |
| Online Draft General Plan Review | 1/4/2024 - 3/4/2024 | 5,300+ views; 280 comments and 70 commenters |
| Online Future Land Use Map/Growth Strategy Map Review | 1/4/2024 - 3/4/2024 | 110+ comments |
| Tomorrow's Mesa Website Visits | 1/4/2024 - 3/4/2024 | 10,000+ visits |

HOW DID THE PUBLIC COMMENT?

Project Website:

- Directly in the draft Plan via Konevio
- Directly in the draft Placetypes and Growth Strategy Map
- Long-form Survey
- Short-form Survey

In-person:

- Library booth comment cards
- Open house comment cards
- To staff at neighborhood meetings
- Zen City Survey (3rd party survey and analytics tool)
- Email
- Traditional Mail



PUBLIC COMMENTS - BY THE NUMBER



Nearly 1,200 comments total!



339 comments via Konveio (online review software and public library booths- **Draft Plan, Appendices,** and **Action Plan**



190 survey responses

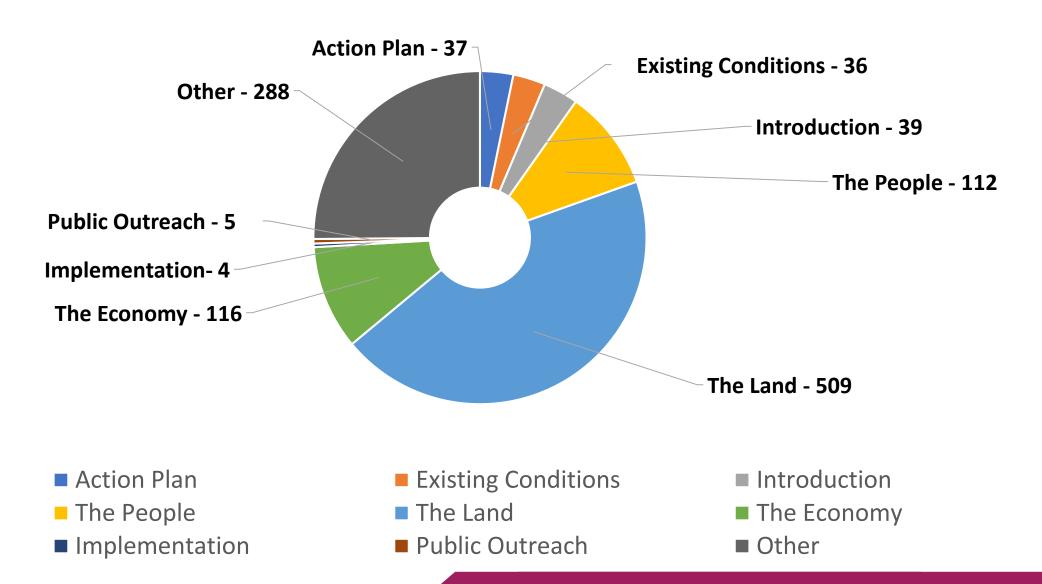


110 Placetype Map and Growth Strategy Map comments



480 unique comments from 842 ZenCity survey respondents

PUBLIC COMMENTS - BY TOPIC



PUBLIC COMMENT- THE PEOPLE

Great Neighborhoods

- Need for neighborhood/sub-area planning
- Protect neighborhood character
- History, Arts, and Culture
 - Support for investment in arts and culture
 - Protect historic resources
- Public Safety
 - Concern over increased crime
 - Desire for increased police and park ranger presence
 - Continue to address homelessness



PUBLIC COMMENT- THE LAND

Land Use and Urban Design

- Placetype and Growth Strategy Map
 - Requests for designation changes
 - Comments on existing conditions many items too specific for the General Plan
- Current urban form less warehousing and data centers, improved aesthetics

Circulation and Mobility

- Enhance bike facilities and canals
- Light rail pro and anti-sentiments
- Comments on existing conditions many items too specific for the General Plan

Housing

- Need for affordable housing
- Targeted density not all neighborhoods

PUBLIC COMMENT- THE ECONOMY

Economic Development

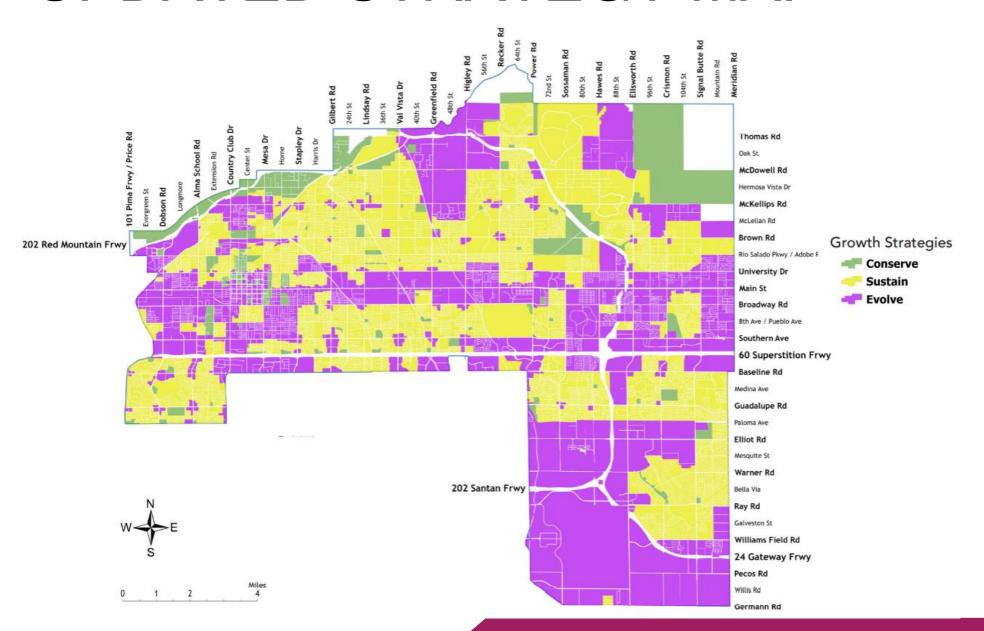
- Concern over the number of Industrial land uses
- Desire for more retail and dinning opportunities
- Continue to recruit high paying job businesses
- Environment, Conservation, Energy, and Water
 - Heat island effect and desire for more shade
 - Open space conservation
 - Water conservation
- Public Facilities
 - Responsible resource management
 - Renewable energy use



SUMMARY OF CHANGES

- Minor editing throughout
- Most changes within The Land chapter
- Changes to the Placetype and Growth Strategy Maps based on public feedback
- Consolidated the "Enhance" and "Grow" growth strategies, now "Evolve"
- Incorporated growth strategy descriptions within Placetype descriptions
- Incorporated additional urban design characteristics within Placetype descriptions
- Increased density in the Downtown Placetype
- Removed consistency criteria tables and simplified the land use consistency section

UPDATED STRATEGY MAP



UPDATED PLACETYPE MAP

